Appendix 44 Springwater Community Plan Summary Report

SECTION 1

INTRODUCTION

The purpose of this document is to summarize the planning process, public involvement, and the major elements of the Springwater Community Plan and its implementing Springwater Plan District. It is a "stand alone" summary document that explains the why, where, how, and what of the Springwater Community Plan. It summarizes the factual information that is the basis for the proposed Springwater Goals and Policies and the Springwater Plan District land use and development code. It amends Volume 1 – Findings of the Gresham Community Development Plan.

The preferred concept plan served as the basis for development of the Springwater Community Plan as a series of documents that update the Gresham Community Development Plan (GCDP) and meet the requirements of Metro Urban Growth Management Functional Plan (UGMFP) Title 11 regarding planning for urbanization. The Springwater Community Plan includes the following elements:

- Summary Report (amendment to Volume 1 GCDP)
- Annexation and Development Strategy (amendment to Volume 1 GCDP)
- Development Plan Policies (amendment to Volume 2 GCDP)
- Public Facilities Plans (amendment to Volume 2 GCDP)
- Development Plan Map (map amendment to Volume 2 GCDP)
- Development Code (amendment to Volume 3 GCDP)
- Natural Resources Report with an ESEE Analysis (amendment to Volume 1 GCDP)
- Transportation System Plan (amendment to Volume 4 GCDP)

1.1 Executive summary

The Springwater Community Plan (Plan) describes an urbanization plan for the Springwater Community that will meet the intent of the December 2002 Urban Growth Boundary (UGB) expansion of bringing

high value, family-wage jobs to Gresham. The Springwater Community¹ is 1,272 acres of unincorporated Multnomah County land that lies south (to the County line) and east (as far as 282nd Avenue) of the current Gresham city limits (see Figure 1). This Plan was developed by the City of Gresham in partnership with Multnomah County and in cooperation with Metro, Clackamas County, and others through an 18-month planning process involving residents and property owners, area stakeholders, City staff and appointed and elected officials, and consultant team members.

The Plan is the blueprint for a new community that emphasizes economic development and livability in a sustainable environment. It has a planned capacity for 17,000 new jobs through a mix of employment areas that maintains opportunities for large scale industrial development while allowing the flexibility to respond to market conditions and promoting development within the area's natural topography. Residential areas are proposed in portions of Springwater that are not suitable for employment uses. These areas include a mix of housing from medium-density attached housing units in an urban setting to very large lot residential areas nestled at the foot of Hogan Butte. A Village Center will have services for employees and residents and serve as a focal point for the community. A natural resource protection and enhancement program will protect water quality and habitat in Springwater, and will help maintain the scenic character of the region as development occurs. Finally, new infrastructure – including an interchange on Highway 26 – will support the community's urbanization.

The major steps in the planning process were:

- Inventory of base conditions and projections of land-use, transportation, natural resources, and infrastructure needs.
- Market analysis evaluating current market conditions and trends impacting economic development of industrial uses, village center characteristics, and housing needs.
- Initiation of public process to gain input and provide information including utilizing open houses and workshops, newsletters and other mailings, surveys, and posting of draft documents, schedules, and other information on the web at www.ci.gresham.or.us/springwater/.
- Establishment of an advisory group, the Community Working Group (CWG), a 23-member body representing a diversity on interests including Springwater residents and property owners; neighborhood associations; business owners and developers; school districts; fire, police, and

¹ It consists of 1,152 acres that were added to the Urban Growth Boundary in December 2002 and 120 acres that have been in the Gresham urban services boundary since 1983 but which has never been annexed to the city or had planning done for future urbanization. The Springwater study area included, in addition to the Springwater Community, the "Brickworks site" and unincorporated Clackamas County land. The Brickworks site is 183 acres of existing Heavy Industrial designated land in Gresham and was analyzed to help determine how it could work with the Springwater Community. A separate report will be issued for the Brickworks site. The Clackamas County land was initially studied for analysis purposes primarily concerning public facilities. It is now part of the City of Damascus. All areas were included in the study, scenario development, and concept plan. Only unincorporated Multnomah County is included in the Springwater Plan District. See Figure 2.

urban services providers; elected and appointed officials; and environmental and livability organizations.

- Establishment of project goals.
- Development of four scenario plans.
- Evaluation of the scenarios and preparation of a draft Concept Plan.
- Endorsement of final draft Concept Plan.
- Development of Comprehensive Plan Amendments to establish the Springwater Plan District.

The Springwater Community will be a major employment district. Key elements of the Plan are:

- A 384-acre industrial sub-district located east of Telford Road and Johnson Creek. These
 industrial lands will accommodate large site (50+ acres) development but be flexible enough to
 allow for business park type development. Initial targeted industries include specialized
 software applications, recreational equipment and technology, corporate headquarters,
 specialty food processing, and renewable energy technologies.
- A research and technology industrial sub-district of approximately 106-acres located between Hogan Road and Telford Road south of the proposed Village Center near McNutt Road. This sub-district provides for future industrial uses that primarily occur in office buildings. Targeted uses include corporate headquarters, knowledge-based industries such as graphic communication and creative services; research and prototype development and testing; professional services such as computer, accounting, and legal services; and medical services. Retail and professional service uses that cater to the daily needs of its customers are limited in size and are primarily to serve the industrial workers and businesses.
- A 23-acre mixed-use Village Center located near McNutt Road between Hogan Road and 252nd/Palmblad. This sub-district will provide retail and service opportunities for nearby residents and employees. It is intended to be anchored by a grocery store. Housing will be permitted in the second or third stories about the commercial uses. The Village Center will also have civic opportunities including a small park and park blocks.
- The Village Center will be supported by about 43 acres of a townhouse sub-district located near
 the Village Center along Hogan and 252nd. This is a moderate density sub-district allowing
 attached or detached housing on individual lots and will provide housing choices for the
 industrial and office sub-district employees.
- About 99 acres of a low density residential (6,000 square foot lots) sub-district located generally north of the Village Center between Hogan and Johnson Creek with a small area located on the east side of 252nd Avenue/Telford Road. The lands for this sub-district have modest slopes that are not generally suited for the industrial uses that were originally envisioned in this area at the time the Springwater Community was brought into the UGB.

- About 97 acres of a very low density residential (12,000 square foot lots) sub-district located on
 the west side of Hogan Road and east side Hogan Road north of Botefuhr Creek. The lands for
 this sub-district provide large lot and estate housing choices and are generally located on more
 sloped lands. The acreage does not include the improved golf course lands. Lands on the west
 side of Hogan Road were brought into the UGB primarily as residential lands.
- An emphasis on sustainable design and in the industrial lands on sustainable industries.
- A new arterial and collector system to serve the new land uses. Phased improvements to US
 Highway 26 to allow for incremental industrial development. When completed there will a new
 interchange at a new southern arterial that will connect to Rugg Road and Orient Drive, and a
 new grade separated bridge-crossing at a new northern collector street that will connect 257th
 Avenue, Telford Road, and the Village Center. Regional transit service will loop through the
 Springwater Community via Hogan Road, the new southern arterial, and 257th Avenue/Orient
 Drive.
- A natural resources program that integrates the main stem of Johnson Creek and its tributaries
 with the new urban land uses while providing for the protection and enhancement of its natural
 resource functions including riparian habitat, water quality, and flood control.
- Three new parks that will provide recreational opportunities for residents and workers, and a trails system that will provide connection to the regional trail system and bike and pedestrian travel between employment, village center, and residential neighborhoods.
- Included in the Plan is a 159-acre area commonly known as the "Brickworks Heavy Industrial Site", located at the southeast quadrant of SE Hogan Road and SE Palmquist Road. This site is within the current Gresham City Limits and has been designated as Heavy Industrial (HI) since the City's 1980 Plan adoption. With the exception of two schools, the area has seen only very minimal industrial development and is still primarily vacant. The City has adopted the Springwater Plan subdistricts for this overall area in order to more adequately meet contemporary industrial and employment needs. The Springwater Plan expansion and the application of the new subdistricts was done subsequently to the adoption of the overall Springwater UGB Expansion Area. Section 4.9, Volume 1, Appendix 44 provides the supplementary information relating specifically to the Brickworks Site. The information in Section 4.9 modifies the overall analyses of Appendix 44, Section 4, Tables 1, 2, 3 and 4 but adding assumptions and capacities for the Brickworks Site as provided in Section 4.9.

(Amended by Ordinance 1634 effective 1/18/07)

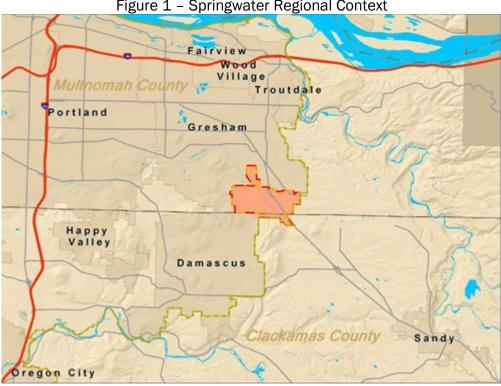
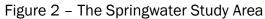
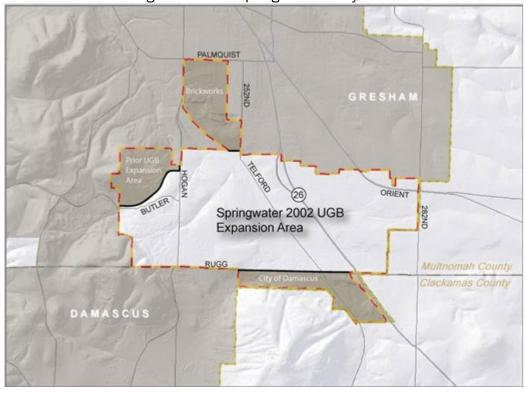


Figure 1 – Springwater Regional Context





1.2 Purpose

In December 2002, Metro brought 18,700 acres of previously unincorporated land into the Metro area UGB for future urbanization. Metro is required by the State to expand the UGB to accommodate future population growth. This expansion included the Springwater area, much of which was designated by Metro as Regionally Significant Industrial Area (RSIA). Previously Springwater was intended primarily for exclusive farm and multiple agricultural uses. The UGB expansion included 4,300 acres of land in Clackamas County south of Gresham and Springwater. The development of the Springwater Community Plan was closely coordinated with planning efforts related for that area.

Before urban development can happen in Springwater a comprehensive planning effort is required. Oregon state law (Planning Goal 14) requires planning for newly urbanized areas in order to ensure orderly, efficient growth. Title 11 of the Metro UGMFP has plan requirements for the UGB expansion area that the City needs to address and adopt into its comprehensive plan. The Metro ordinance bringing Springwater into the UGB and an Intergovernmental Agreement (IGA) between the City of Gresham and Multnomah County also establish guidelines and requirements when planning for the Springwater Community.

Comprehensive planning is also required to ensure that the Plan meets the City and region's needs of providing high-quality jobs in east Multnomah County, while balancing other priorities for the area such as preserving and enhancing natural resources and providing infrastructure in the most cost-effective method possible.

What is RSIA? RSIA refers to Regionally Significant Industrial Areas. The Springwater area was designated a RSIA by Metro in 2002. The purpose of RSIA is "to provide and protect a supply of sites for employment by limiting the types and scale of non-industrial uses in RSIAs." Because there are a limited number of areas appropriate for large-scale industry in the region, it is important to preserve these, and to help industry operate efficiently by ensuring that RSIAs have access to high-quality transportation facilities.

1.3 Plan Area

Springwater enjoys a geographical location that is aesthetically pleasing and ecologically diverse. Its environmentally sensitive natural features include unique habitats such as the western buttes with their steep terrain; seasonal drainages; springs and seeps; ponded wetlands; a two-mile section of mainstem Johnson Creek; and four miles of major tributaries. Johnson Creek is the region's principal basin that feeds into the Willamette Valley.

Steeper slopes on the western buttes are typically forested and contain some areas of seeps and springs that feed the tributaries of Johnson Creek. The buttes are basaltic lava domes and were formed during the Pliocene epoch, which was a time of sporadic small-scale volcanic activity throughout the region. The buttes were cleared in the early 1900s, but are now covered mostly by mid-succession forest that is 60 to 100 years old. The lowlands were originally forested but were cleared in the late 1800s and early 1900s for farming and timber. The majority of the lowland areas has remained in agricultural and residential use and in many areas has been tiled for drainage.

Johnson Creek is one of the primary tributaries to the Willamette River. Its fish-bearing waters and riparian corridor form the spine of the natural resources through the Springwater Community. Nearly two miles of Johnson Creek runs through Springwater flowing west before entering Gresham. NOAA Fisheries considers the main stem of Johnson Creek (including the Springwater section) as critical habitat for Lower Columbia River steelhead and Chinook, and it has been listed as essential fish habitat for Coho and Chinook. The Oregon Department on Environmental Quality (DEQ) lists Johnson Creek as a water quality limited stream and on the 303(d) lists for various toxins, temperature, and fecal coliform. DEQ is required by the federal Clean Water Act to maintain a list of stream segments that do not meet water quality standards.

As an urban stream, Johnson Creek is affected by the concentration of human activities along its banks. Numerous groups and jurisdictions, including the City of Gresham, are working to improve fish passage facilities and water quality in Johnson Creek and to restore native vegetation to its banks.

Springwater contains forest types in the Willamette Valley vegetation zone including Douglas fir and Western red cedar that are the primary conifer species while broadleaf trees include red alder, Oregon ash, big leaf maple, and black cottonwood. Other woody vegetation such as Nootka rose, Indian plum, willow, and red-osier dogwood also are found in Springwater. One distinctive species found in Springwater is the Hogan Cedar. Hogan Cedars are a unique species of the Western Red Cedar and are found in a large grove along Johnson Creek at the southern corner of the Brickworks site. These cedars are well over 100 years old and many are as tall as 150 feet, and it is believed they are only found naturally in nearby surrounding areas.

Wildlife in the Springwater area is diverse, but typical for western Oregon. Black-tailed deer are the largest mammals to be commonly found in and around the site. Smaller animals include skunks, raccoons, chipmunks, squirrels, and opossums. Common species of bird include red-tailed hawk, robin, song sparrow, Berwick's wren, house finch, cedar waxwing, violet-green swallow, belted kingfisher, great blue heron, mallard, wood duck, and the black-capped chickadee.

Rural residential uses primarily characterize Springwater. In the 2000 census there were 298 households and 833 people in Springwater (includes Brickworks site but not the City of Damascus.) Of these residents, 58 percent were over 35 years old and 22 percent were school age children. The population in Springwater is older than that of Gresham as a whole although school age children are about the same. White, non-Hispanic/Latino residents made up 90 percent of the Springwater population in 2000, with Hispanic/Latinos comprising the next largest ethnic group, which closely mirrors the ethnic make up of Gresham.

Other uses include a portion of a golf course (Persimmon) that occupies much of Springwater on the west side of Hogan Road, and few small commercial buildings especially near Orient Drive. The study area includes a total of 437 tax lots, of these 27 parcels are over 10 acres, 40 parcels are between 5 and 10 acres, and 370 lots are 5 acres or less. The largest single undeveloped parcel is approximately 40 acres.

The existing transportation system was designed primarily to serve the rural residential uses and farm to market route for past agricultural uses. The existing roadway network has mostly rural characteristics. The arterials are generally fast moving with most intersections either having no traffic control or only stop signs. Highway 26 is the major thoroughfare that traverses the study area, connecting Gresham with both Portland (to the west) and Sandy (to the southeast). Hogan Road/242nd Avenue also provides a north/south connection through the western portion of Springwater between cities north of Gresham and Damascus.

There are no public water, wastewater, or stormwater systems. Water is currently accessed via underground wells and wastewater is primarily treated in private subsurface disposal systems. Stormwater runoff is conveyed to natural drainage areas or to drainage ditches adjacent to local roads.

There are no public parks in Springwater, although the area is bisected by the Springwater Corridor Trail – a regional trail running parallel to Johnson Creek. This trail was created by the cities of Gresham and Portland to replace the rail line that once ran between Portland and Clackamas County.

SECTION 2

PUBLIC INVOLVEMENT

2.1 Introduction

Public involvement was used early in the planning process to help identify community values and incorporate goals and opportunities identified by members of the public into initial planning efforts. The public involvement process continued through development of the Plan to gain public input, help evaluate issues and alternatives, and guide the process to maximize the interests of all community stakeholders. A public involvement plan was drafted and submitted to the Citizen Involvement Committee who endorsed it at their November 6, 2003, meeting.

The goals of the public involvement and information program for the Plan were to:

- Maximize the community's voice, provide information about the plan and the process, and to gain community consensus
- Include City and regional stakeholders in the planning process
- Consider the existing diversity of the communities
- Provide specific and relevant information and answers to the public
- Coordinate with Damascus and other regional governments
- Provide community education
- Consider other issues and initiatives

2.2 Key Methods

To achieve these goals, the project team developed a public involvement and outreach plan that included the following elements:

- An extensive multi-media public outreach effort including a project website, six newsletters (including four, full-color newspaper inserts), press releases, and four postcards
- Stakeholder interviews with 42 area property owners; neighborhood groups; neighboring jurisdictions; and business, natural resource, and other interest groups
- A 23-member Community Working Group which met monthly throughout the project and participated in open houses and workshops
- Four community open houses and one community workshop used to gain input regarding preferred development patterns, issues to address, and ideas to consider
- Informational displays at the open houses and workshops, and for viewing at Gresham City Hall and the Gresham-Barlow School District
- Two web-based surveys, implemented in conjunction with two open houses, and used to gather community input on the scenarios
- Focus groups used to gather professional experts to discuss issues related to sustainability, industry, residential development, industrial development, natural resources, and the Brickworks site
- A brokers panel to answer questions related to property values, annexation, plan adoption and timing
- Community/Agency briefings with City of Gresham elected officials, appointed commissions, business and neighborhood groups, and interest groups
- A postcard mailing in June 2005 providing information on the legislative hearing and how to testify

Through these efforts and through the personal communications of the project team, a number of stakeholders were included in the planning process. These include the following:

- Gresham Area Chamber of Commerce
- Gresham Chamber Governmental Affairs Committee
- City of Gresham Advisory Committees
 - Transportation
 - Parks
 - Historic Resources
 - Finance Committee

- o Development Advisory Group
- Neighborhood Coalition
- Educational Groups
- Mount Hood Community College Joint Leadership Council
- Gresham-Barlow School District Long Range Planning Committee
- Partner Jurisdictions
 - Damascus/Boring Advisory Committee
 - Multnomah County Board of Commissioners
 - City of Damascus City Council
 - Clackamas County Commissioners (tour and meeting)
 - City of Sandy
- State Organizations and Agencies
- Oregon Economic and Community Development (tour)
- State Legislators (tour & meetings)
- Joint meeting, Senate Transportation and Economic Development Committee and House Trade and Economic Development Committee
- Governor's Economic Revitalization Team
- Oregon Department of Transportation (tour)
- State Treasurer
- Johnson Creek Watershed Council
- League of Oregon Cities -- Industrial Lands session
- East Metro Cities Regional Issues Forum
- Metro/Hood River Economic Revitalization Team
- City of Gresham Industrial Workshop
- Port of Portland
- Gresham Board of Realtors
- Oregon Science & Technology Partnership
- Kelly Creek Neighborhood Association
- Southwest Gresham Neighborhood Association

- Portland General Electric
- East Metro Association of Realtors

Table 1 shows the timeframe for public involvement activities. Highlights of key findings are included below.

	Table 1 - Timeline of Lable Involvement Activities						
	Technical Steps						
	Inventory & Develop Evaluate & analyze scenario alternatives identification alternatives		Recommend alternative & develop Concept Plan		Implementatio n Plan review & adoption		
Task	Fall '03	Winter '04	Spring '04	Summer '04	Fall '04	Winter '04	Spring '05
Public Information	+						•
Stakeholder Interviews/ Meetings	♦	\Diamond					♦
Community Working Group		* *	* * 3	**	* *	*	* *
Community Open Houses	\Diamond	<	>	\Diamond	\Diamond		\Diamond
Community Agency Briefings	+						•
Documentati on	-						•

Table 1 – Timeline of Public Involvement Activities

2.3 Key Findings: Stakeholder Interviews

In November 2003 the City of Gresham conducted 13 meetings involving 42 property owners and other stakeholders, and also provided a briefing to the Gresham Citizen Involvement Committee. The individuals selected for interviews represented a range of local and regional interest groups, neighborhood associations, developers, agricultural users, property owners, and community facilities. The purpose of the interviews was to provide an opportunity for community leaders and residents to:

- Find out about the project
- Identify other community members who should be involved
- Inform the project team about how they would like to be involved in the project as it developed
- Allow stakeholders to share their perceptions of issues or concerns regarding the project

All participants were asked the same questions related to how they had been involved in Springwater planning to date. Common question were what opportunities or constraints they saw, what they thought would be the biggest issues to address in urbanization and why, and issues or concerns regarding specific topical areas applicable to Springwater (i.e., industrial development, residential development, public services, natural resources, etc.). A complete stakeholder interview summary is included in the Reference Documents. Major opportunities and constraints identified by the stakeholders are outlined in Table 2.

Table 2. Stakeholder Identified Opportunities and Constraints

Opportunities	Constraints
Bringing jobs to the area	Transportation connection to I-84 (lack of)
High end housing	 Ability for the area to attract large employers
Regional park facilities	 Competition is on a statewide and national
Improving protection for natural areas	scale for attracting industry
Limiting commuter miles driven	 Once the natural areas are removed from consideration for development, there isn't
 Bring high paying jobs to the area not just warehousing or service industry jobs 	a lot of land to develop
Balances the region with a good job to	 Property owners who don't want to annex or sell
housing mix	Too much protection for natural resources
 The natural settings is a unique and compelling selling point 	 Lack of infrastructure and inability to pay to put it in
	 Assembling property into large parcels may be challenging

2.4 Goals and Policies Adopted by the Community Working Group

A 23-member Community Working Group (CWG) was formed to provide "on the ground" guidance to the City regarding issues of importance to the community. The CWG served as the advisory group to City technical staff. The CWG represented the range of interests and issues that needed to be addressed as the Plan was developed.

The CWG helped develop goals and policies to guide the development and evaluation of the planning alternatives. The following Goals² were adopted by the CWG in order to guide the plan and provide a 'yardstick' by which to evaluate plan proposals in the following topic areas:

² A detailed list of the goals and policy statements is provided in the Springwater Goals and Policies section of the Springwater Community Plan report.

- Create a Community
- Economic Development
- Sustainability
- Livability
- Transportation
- Natural Resources

Create a Community

The Springwater Community shall be an economically and environmentally sustainable community.

The primary focus of the Plan will be on providing a high number of industrial and industrial related jobs that enhance the economic viability of Gresham, the greater east Multnomah County region, and their citizens. Industrial and employment lands will be complemented with a village center and housing and will be carefully integrated with the upper Johnson Creek system. Sustainable "green" building and development practices will enhance the community's unique character while supporting the protection and restoration of the area's natural resources.

Economic Development

The Springwater Community shall provide industrial land that will generate a variety of family- wage job opportunities. Job creation is aimed at correcting the imbalance between the number of households and the number of jobs in the East Metro region and increasing the City's economic strength. The Plan will actively encourage businesses with an interest in sustainability and protecting the community's rich natural resources. Springwater will include a village center that can serve residents, employees, and businesses.

Sustainability

The Springwater Community shall foster sustainability through encouraging businesses, industries and homes that are built with and practice good environmental stewardship. This shall be accomplished through green practices that include energy-efficiency, water conservation, and reduced pollution, but avoid environmentally harmful materials and processes. The Springwater Community strives to be a model for successful sustainable industrial development. Development also shall preserve, restore, and enhance natural resources by meeting or exceeding local and regional standards. Land uses, transportation systems, and natural resources shall be carefully integrated and balanced.

Livability

The Springwater Community shall have a high quality of life. This will be accomplished through compact and sustainable development; a range of housing choices; walkable neighborhoods; access to natural resource areas and open spaces for employees in the community; preservation of natural

resources; and a variety of transportation choices. The community will encompass a village center or series of village centers that provides needed services for employees and residents in an attractive and human-scale environment. A range of housing choices will be provided within close proximity to services and/or employment areas. Overall, the community shall be a unique environment that creates a sense of place both for residences and businesses, and acts as economic attractor.

Transportation

The Springwater Community will encompass a well-planned transportation system that supports the Springwater Community Plan, while promoting transit, walking and bicycling. Good design can also avoid the effects of heavy traffic on neighborhood safety and the natural environment. A well-connected transportation system using trails, bike routes, and a variety of street types reinforces a sense of community and provides adequate routes for travel. The site should provide good connections to and from the employment areas and the surrounding community, as well as regional freight and transportation centers.

Natural Resources

The plan will preserve, protect and enhance natural resources. It will define, protect, restore, and enhance significant natural resources, including stream corridors, wetlands, and forested areas. Resource areas will provide the basis for identifying development constraints as well as serving as open space amenities for the Springwater Community. Resource protection and enhancement will be a shared responsibility of property owners, developers, and governments.

SECTION 3

CONCEPT PLAN

3.1 Introduction

An essential step in developing the Plan was to create a Concept Plan. A Concept Plan addresses land use, transportation, natural resources, and public facilities patterns and strategies. It provides the basis for future decisions on land use (land use designation and development code), protection of natural resources, and the provision of urban services and facilities. The Springwater Concept Plan³ was developed using a scenario planning process. Utilizing a number of variables that will impact the development of Springwater over the next 20 to 40 years scenario planning considers several possible land use patterns and sees how they match with the community's goals.

³ A Concept Plan was developed for the entire 1,700-acre Springwater area including the "brickworks site" and the "Clackamas County site". A later decision was made that the Concept Plan could be used as the basis for a future plan map changes to the brickworks site. A Concept Plan was created in Clackamas County for analysis purposes and with its incorporation as part of the new City of Damascus a decision was made to forward the concept plan recommendations to the City of Damascus for their use.

3.2 Scenario Planning

Scenarios are not forecasts or predictions. The Springwater scenarios (Figure 4) are possible futures as Springwater transitions from a rural to an urban area. They are based on existing conditions; on economic, environmental, demographic, and other trends; and on the community's values, goals, and objectives for Springwater. The scenarios are tools to compare how different land use patterns and polices are likely to affect the urbanization of Springwater and which strategies will best meet the Springwater goals while providing for flexible responses as circumstances change in the future.

Scenario planning involves a hands-on workshop process. For Springwater there were three distinct workshop participant groups. The first participant group was project and City staff. The second group was the Gresham Planning Commission. And the third group was Springwater residents and property owners and other stakeholders at a public workshop held at the Hogan Cedar Elementary School. Volunteers from the City's mediation program facilitated at the public workshop.

The hands-on process is that each table (about 8-10 persons at the public workshop) has a map and a chip set. Each map was the same and included the existing road system as well as environmental and topographic features. Each map showed areas considered unbuildable. These included a 200 foot area along both sides of Johnson Creek, a 100 foot area along both sides of all tributaries to Johnson Creek, a 50 foot area around all wetlands, FEMA 100-year flood plain, 25% or greater slopes, and the golf course.

The workshop also featured other maps to help inform the participants' map-making decisions. These included maps that showed the lands that:

- Are relatively flat, have potential to be in larger sites, are adjacent to Highway 26, and relatively not constrained by environmental features (the lands were east of Telford Road)
- Have similar characteristics as above but have significant site improvements (primarily housing).
- Have similar characteristics as the first bullet except not adjacent to Highway 26 (these lands west of Telford Road and south of McNutt Road.)
- Moderately sloped (6-15%) and most affected by streams features (primarily between Hogan Road and Telford Road, north of McNutt Road)

Three chip sets were developed, each representing an economic development program based on the economic research and on the land use, transportation, and environmental needs analyses. The dominant element of the chip sets was the type and character of the employment designations. Each set had differing amounts of large lot industrial (RSIA), small lot industrial, and business park/office chips. A commercial component included commercial center and mixed-use chips. The housing component was added to the chip sets according to the types of housing most likely to be demanded by the employment uses and included small and large lots single family and apartments and townhouses.

Each chip was scaled to the map and represented a specific area and a specific number and type of jobs or housing. Participants were able to modify transportation elements, designate the location of industrial, office, retail, and housing uses, and consider access to open space and trails. The same unbuildable lands (steep slopes, wetlands, floodplains, and stream buffers) were held constant in each scenario developed.

3.2.1 January 2004 Community Workshop

A community workshop was held at the Hogan Cedar Elementary School in January 2004 to obtain public input to help create three different scenarios. Approximately 85 persons were in attendance. The hands-on scenario process teaches participants about the land use issues involved in Springwater planning and allows the project team to learn what solutions the participating public will support. The format of the workshop included a presentation; small group development of a scenario map; group presentation of each scenario; and a question and answer session (Figure 4).

At this community workshop, eleven maps were developed. The maps had the following common themes:

- The large site industrial chips tended to be placed on the east side of Telford Road.
- Instead of industrial chips, office and mixed-use chips tended to be placed between Hogan Road and Telford Road.
- Wide spread support for majority of the area to be employment. However, also support for some residential between Hogan Road and Telford Road and west of Hogan Road in the more sloped areas.









Small Group Table

Scenario Presentation

Q & A Session

3.2.2 Alternative Scenarios

The January workshop resulted in eleven scenario maps, and five maps were developed by City staff and the Planning Commission. All of the maps were converted to digital maps using a geographic information system (GIS), which allows them to be viewed in combination and separately. By combining all the maps together into a composite it is was evident that participants in general saw the eastern portion of the site as the most suitable for large-scale employers and the sloped land to the

west for residential uses. The land in between was seen as best for industrial-related office uses. There was no clear distinction on where to locate the Village Center.

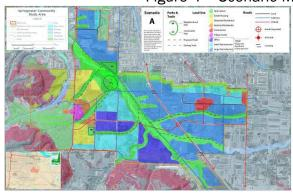
Utilizing these digitized maps project staff developed three scenarios. After reviewing the results from the workshop and three preliminary scenario concepts, a small group of CWG members felt that they wanted to derive a fourth option. The fourth scenario was developed as a sketch. These four scenarios are shown in Figure 4.

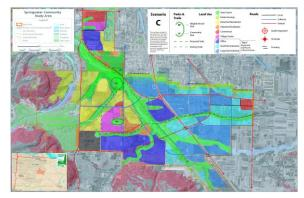
The three scenarios had similarities and differences. [As the fourth scenario was a sketch it was more difficult to evaluate number of jobs, housing, etc. than the GIS derived scenarios.] The scenarios all emphasized an employment-based community built around a strong natural resource network. Each accommodated more than the target 15,000 new jobs – the scenarios ranged from 16,700 to 17,700 projected jobs, reflecting differences in both the amount of land used for jobs and the types of jobs created. Each of the three scenarios had approximately 1,000 jobs in the commercial center and Village Center (except the Fourth Scenario which had about 400). Each of the scenarios had a balanced mix of housing types, with large lot residential housing being the least amount of housing units. Industrial (large and small site) were located in each scenario east of Telford. Each had a village center that anticipates housing over retail and is located between Hogan and Johnson Creek, although not in the same place. Each has a park and trail system although located at different place. All of the scenarios were based on the same buildable lands analysis, and therefore used the same amount of land for development. Several key differences between the scenarios are highlighted below and in Table 3.

- Scenario A emphasizes industrial employment, providing more large-scale, regionally significant industrial jobs than the other scenarios. Only the fourth scenario provided less housing. It has the smallest Village Center. A community park is proposed at the confluence of McNutt Road and Johnson Creek. Highway 26 has two elevated crossing and one at-grade intersection.
- Scenario B has more emphasis on smaller-scale industrial and office/business park jobs. It has
 the second most housing. It has a larger Village Center than Scenario A. A community park is
 located at the "five creeks" confluence where Johnson Creek bends to the east. Highway 26
 has two at-grade intersections.
- Scenario C provides significantly more housing as the other scenarios and focuses much more heavily on office and business park type employment, with less emphasis on industrial employment. It has the largest of the Village Centers. Highway 26 has a interchange at the northern and two southern overpasses.
- The fourth scenario appears to provide for the most industrial jobs and the second most office/business park jobs with the least number of households. It was created primarily to show how development could occur in a way that meets the basic economic development goals of the project while putting more emphasis on environmental protection.

Figures 4 through 7 and Table 3 show the differences between the three scenarios. A rough analysis of the fourth scenario sketch was also included for comparison purposes.

Figure 4 - Scenario Maps and Fourth Scenario Sketch





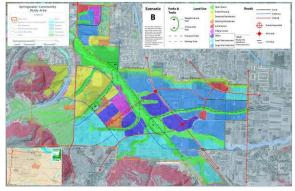




Table - Comparison of the Scenarios

Opportunities	Constraints	Housing Units
Scenario A	16,724 Includes 6,915 RSIA, 4,929 small scale industrial, 3,840 office/business park*	1,600
Scenario B	17,615 Includes 4,603 RSIA, 5,955 small scale industrial, 5,865 office/business park*	2,542
Scenario C	17,688 Includes 2,120 RSIA, 4,287 small scale industrial, 9,872 office/business park*	3,695
Fourth Scenario	14,847 Includes 6,376 RSIA, 2,680 small scale industrial, 5,260 office/business park*	1,341

See Reference Documents for a full table of acreages and a breakdown of housing types.

^{*}Breakdown of jobs does not include "commercial center" and "village center" employment which averaged around 1,000 jobs in scenarios A, B, and C and about 400 in the fourth scenario.

Figure 5 – Jobs/Housing Comparison of the scenarios

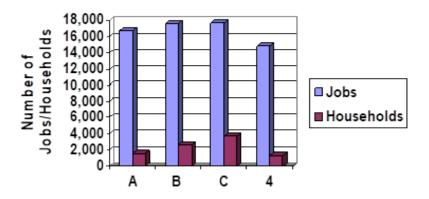


Figure 6 – Jobs Mix Comparison of the Scenarios

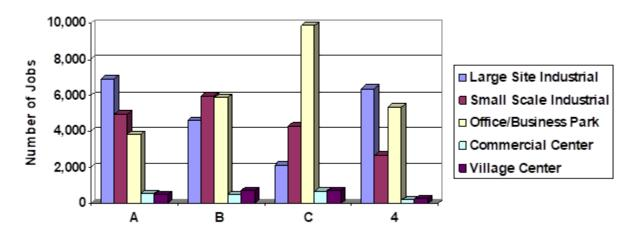
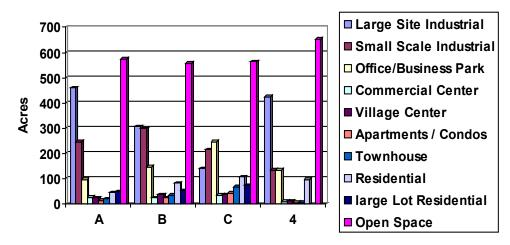


Figure 7 - Land Use Comparison of the Scenarios



3.2.3 Evaluating the Scenarios

The Springwater Project Goals and Policies (as endorsed by the CWG) provided the basis for evaluating the scenarios. Does the scenario show an economically and environmentally sustainable community? Will the scenario foster family-wage job opportunities? Would the scenario foster environmental stewardship? Would the scenario provide a high quality of life for residents? Does the scenario show a well-planned transportation system that supports non-vehicular transportation? Would it preserve, protect, and enhance natural resources? Each of these questions was answered by evaluating a range of measures for each scenario, and determining which elements from the different scenarios best met the goals and policies.

Computer modeling and other analytical tools were used in evaluating the scenarios.

- A land use model, which not only maps existing conditions but also allocates future growth
 using various assumptions, was used. The land use model keeps a running inventory of how
 land resources are used and other data such as number of jobs and households, acreage of
 parks, and the average annual wage for each of the scenarios.
- A transportation model which is used to design future transportation systems and evaluate the consequences of these systems in terms of congestion measures, pollution, time spent in traffic, and trade-offs between cars and public transportation was used.
- Other models used to evaluate the scenarios included stormwater runoff, sanitary sewage generation, and water demand. This evaluates where public infrastructure should be located, how big it should be, and estimated rough costs.

Based on the model results and input from the project team, evaluation sheets were prepared for each of the project goals. These sheets contained a listing of all of the evaluation measures used to evaluate how well the scenario met the goal, a description of the evaluation measure, and the results of applying that measure to each of the scenarios. The purpose was to use the public values as captured in the goals to objectively evaluate the strengths and weaknesses of each scenario.

Examples of the evaluation criteria include:

- Number of jobs and households
- Amount of land used for jobs and households
- Job to household ratio
- Wastewater, stormwater, and water systems cost
- Total jobs annual wages
- Future assessed property values by development type
- Housing mix
- Employee and residents accessibility to open space

- Land devoted to open space
- Employee and residents distance from trails and parks
- Number of new stream crossings
- Miles of roadways within natural resources areas
- Number of transit trips generated
- Miles of roadway created
- Cost of roadway

Utilizing evaluation sheets, the CWG and the project team determined the best performing elements, or strategies, of the scenarios that should be carried forward for consideration in the Concept Plan.

3.2.4 Key Results of the Scenario Evaluation

The purpose of the scenario evaluation was to develop a Springwater Concept Plan Map as a blueprint for the implementation strategies for a proposed Plan. A key result of the public participation process was that fundamental to the Concept Plan is that it:

- Designate enough land for jobs to meet the project target of 15,000
- Provide housing in support of the jobs and the village
- Preserve the natural environment
- Recognize that topography and existing development patterns may complicate the development process that will require implementation strategies

Other key results were:

- The best opportunities for large site industrial (RSIA on 50 acre parcels) are east of Telford Road. This is because it is generally level (less than 5% slope); would have good access and visibility at Highway 26 without being constrained by the Springwater Trail and Johnson Creek; and there are a few larger parcels that could be combined with smaller parcels to create 50+ acre sites.
- Large site employers were deemed important, but also significant was the need to provide a mix of different types of employment. Of primary importance was the need to be flexible, allowing a range of uses that can respond to market changes.
- Employment and family wage creation is best achieved by a mix of small and large site
 industrial uses and by research, technology and professional service uses in office buildings
 rather than by RSIA designation on all lands east of Hogan Road as originally anticipated by the
 Metro 2040 Growth Concept Plan.
- The area located between Hogan Road and the Springwater Trail/Johnson Creek and to the south of McNutt Road is suitable for office development. It will have arterial access to Highway

26, have frontage on Hogan Road, and be close the Village Center. Office uses are less constrained by slope than is industrial development and will be supportive of the industrial uses.

- The Village Center is important for establishing a "place" for Springwater, can be a moderate size of retail, mixed use and housing, and should take advantage of views of Mt. Hood.
- Housing was determined necessary for attracting businesses, supporting the Village Center, and
 providing a balanced, sustainable community. Housing was located in those areas less desirable
 for employment (mainly slope/environmental and access constraints). Provisions for office
 uses (shifted from industrial uses) suggest the need for less multi-family and more single family
 and other homeownership opportunities. Standard size residential subdivisions north of the
 Village Center would be a good transition from the Village Center and integrate on both sides of
 Brigman Creek.
- Estate housing would be located in the sloped areas north of Botefuhr Creek and on both side of Hogan Creek.
- Attached housing near the Village Center provides support of the Village Center and the industrial employee housing needs.
- The transportation system should follow the natural terrain to minimize stream crossing, and
 use existing roadways to the extent possible for costs savings. There should be two locations
 for access to or crossing of Highway26. Evaluation of specific access configurations is being
 conducted through a separate study called the Springwater US 26 Concept Design and Access
 Plan funded by at State Transportation Growth Management grant.
- Already improved parcels pose a greater development constraint than vacant sites especially in
 the near term. This may be especially true for industrial development as opposed to residential
 (which can incorporate a residential building) or commercial (which command higher rents).
 However, the overall marketing/economic development strategies for Springwater can mitigate
 constraints through techniques such as public-private partnerships, public investment in
 infrastructure, fee waivers/tax credits, and tax increment financing.

3.3 Concept Plan Overview

As a result of the scenario evaluation a Concept Plan Map was developed. It shows the general locations of different land uses, in broad categories such as industrial, office, village, attached housing, and detached housing. The Concept Plan Map is a blueprint that will be refined and implementation strategies added, and will ultimately shape the community development plan and land use designations. The Concept Plan map shown in Figure 8 represents a blend of elements from the four scenarios that were evaluated to best meet the Springwater goals and policies.

Major elements of the Concept Plan are described below.

Economic Development

The land use plan supports the economic development goals adopted by the CWG. The majority of land in the plan is for economic development; and at buildout could result in approximately 17,000 jobs. These jobs will be varied and not solely in traditional manufacturing and warehousing, providing the flexibility for this area to grow under different economic and job growth conditions. The Concept Plan brings the opportunity to lower Gresham's jobs to households ratio closer to the regional average (approximately 1.5).

Employment Areas

Industrial sites, often with large buildings, generally prefer lands on 5% or less slope. The draft concept plan locates the majority of the large site industrial development on the flatter lands east of Telford Road. To support those industrial areas (and serve the neighborhoods to the north) a small commercial area has been sited near 267th Avenue and Orient Drive. The map depicts two separate types of industrial land. Areas with more potential to attract large scale employers are designated as 'Large Site Industrial', while other industrial areas with smaller parcels or some constraints are labeled 'Small Site Industrial'. A third employment category, 'Office', is also shown on the map. Amid these employment designations is one large single parcel marked with a dotted line. This property was being considered by private parties as a site for a mixed area comprised of education, employment, and living space.

Transportation

An improved transportation system for Springwater was developed as part of the Concept Plan. The transportation system includes a network of arterial, collector, community, and local streets that accommodate travel demands and provides multiple routes for travel. Improvements include new east-west arterial connections from 242nd Avenue to Telford Road, improved access to US 26, regional and community transit service, street and trail improvements to accommodate bicycling and walking, and direct and convenient access to employment centers that lead to regional facilities and reduce the possibility of traffic intrusions into neighborhood and rural areas.

The Village Center

The Village Center is located east of Hogan Road along McNutt Road with good planned access to Highway 26. This site has one of the best perspectives with views of rolling hills, buttes, and Mt. Hood to the east. The Village Center needs to have approximately 2,000 households within a 2-mile radius without competing services for the Village Center to develop a grocery store. The Concept Plan accomplishes this.

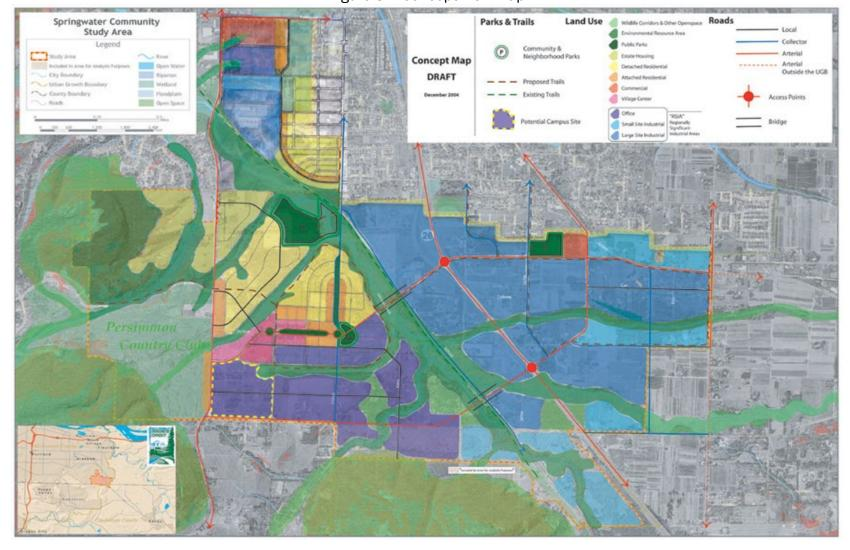


Figure 8 - Concept Plan Map

Park blocks

Park blocks in the Village Center take advantage of the views of the buttes and Mt. Hood to create a dramatic linear open space. This is an axis for the attached residential uses to be located in a manner that provides ample park space and an appealing pedestrian environment. The park blocks will intersect in a Neighborhood Park Plaza that can serve as a gathering place for the community and help establish an identity for the Village Center.

Development of a "main street"

The main street, as the heart of the Village Center, is envisioned as a comfortable pedestrian environment, with ample on-street parking in from on retail stores, and the location for multi-story, mixed use buildings.

Providing quality housing

The Concept Plan represents a sound housing strategy with a wide variety of housing types including a mixed-use Village Center, small lot housing around the park block, standard lot size single-family housing, and large lot single-family homes with views of Mt. Hood to support executive or estate-type housing. The housing supports the other plan goals by helping to create a real community where residents have close access to services and jobs, and takes advantage of the natural beauty and views of the area to provide attractive housing options for business owners and executives.

Resource Areas

The Concept Plan identifies over one third of the land in the study as environmentally sensitive. All critical lands have been identified, including the critical habitat located around Johnson Creek and its tributaries. These are areas that are anticipated to have a range of protection, from lightly limited development to City purchase for protection and enhancement. The Concept Plan places a high emphasis on resource protection and habitat connectivity.

Parks and open space

In addition to the park blocks and Neighborhood Park in the Village Center, the Concept Plan includes two community parks, two trail loops, and acquisition of public open space within Springwater. The community parks are located on opposite sides of the study area, and are designed to serve the needs of the surrounding neighbors. The nature-oriented Springwater Community Park is located along the Johnson Creek Corridor adjacent to the residential districts. It will provide two youth sports fields and a regionally significant natural park area, providing interpretive educational opportunities. The athletic facility-oriented East Springwater Park will be located east of US. 26, and will provide sport fields to serve employees in the industrial areas as well as Gresham neighborhoods to the north. The two loop trails – the Village Center Loop and Employee Loop – will provide bicycle and pedestrian connectivity between the Village Center and riparian areas west of Telford Road, employment areas east of Telford Road, and neighborhoods surrounding Springwater.

Public Infrastructure

Recommended infrastructure improvements for transportation, water, wastewater, and stormwater service are designed around supporting the Concept Plan's implementation, meeting the needs of potential industrial developers, and promoting sustainable development. Water and wastewater improvements were developed to build on Gresham's existing infrastructure, and minimize cost by locating most facilities in planned road right-of-way. Recommended stormwater improvements include a combination of Green Street swales and culverts for stormwater conveyance, as well as regional detention and water quality treatment facilities.

Buffering existing neighborhoods

Along the north edge of the site is a "transitional buffer area" that ensures current Gresham neighborhoods adjacent to the study area will not be adversely affected by the new industrial development. The plan requires that planned industrial development adjacent to residential uses reduce conflict with neighboring activities by providing and maintaining proper transitional zones for industrial uses. Section 9.0100 of the Gresham Code contains updated specific guidelines for buffering and screening.

SECTION 4

SPRINGWATER COMMUNITY PLAN

4.1 Introduction

This section of the report summarizes the Springwater Community Plan. The Plan provides recommendations regarding the unincorporated Multnomah County Springwater area (both the 2002 UGB expansion area and the pre-2002 UGB expansion area), a 1,272 acre area. The Plan also includes a study area commonly known as the Brickworks Site, approximately 159 acres of Heavy Industrial (HI) land inside the existing City of Gresham with Springwater Plan District designations. Such designations were made subsequent to the overall Springwater Plan adoption for the UGB expansion area within Multnomah County. The Brickworks Site analysis is included as Section 4.9 of Appendix 44, Volume 1 of the Gresham Community Development Plan. The legislative process for adoption of a comprehensive plan amendment to apply the Springwater Plan District to the Brickworks Site is being done in two phases. Phase I involves the properties proposed to be RTI-SW, NC-SW, LDR-SW and THR-SW and associated ESRA-SW. Phase II involves the properties to the south of Phase I and are those parcels owned by Mutual Materials currently improved with a manufacturing plant and clay mining as described in the first paragraph of Section 4.9.1. For clarity purposes, where Appendix 44 has specific site descriptions, data and maps, only the Phase I descriptions, data and maps will be included. When the legislative process for Phase II resumes, Appendix 44 will be edited so that all of the Brickworks site descriptions, data and maps including Phase II are provided. The Plan does not include the portion of the study area in Clackamas County (139 acres) as it is now part of the newly incorporated City of

Damascus. After further review and an updated ESEE analysis in 2020 the ESRA was replaced with Natural Resource Overlay (NRO).

This summary consists of the following elements:

- Land Use
- Economic
- Natural Resources
- Transportation
- Sustainable Development
- Public Facilities (Water, Wastewater, Stormwater)
- Parks

(Amended by Ordinance 1634 effective 1/18/07)

4.2 Land Use Element

4.2.1 Springwater Plan District Map and Code

The Springwater Plan District Plan Map (Figure 9) will serve as the key regulatory map for land use in Springwater. The Springwater Plan District Map includes the following land use types: industrial and employment; mixed-use and commercial; and residential. This section summarizes these major land use types.

Part of Metro Council bringing Springwater into the UGB in December 2002 was the adoption of Metro 2040 Growth Concept Design designations. The Metro 2040 Growth Concept map designated the Springwater area east of Hogan Road (242nd Avenue) as Regionally Significant Industrial Areas (RSIA). RSIA are industrial areas with site characteristics that are relatively rare in the region that render them especially suitable for industrial use. The area adjacent to Hogan Road was designated as a Corridor. Corridors are along good quality transit lines, feature a high-quality pedestrian environment, convenient access to transit, and a density recommendation of 25 persons per acre. The rest of the lands were designated as Inner Neighborhood. Inner Neighborhoods are residential areas accessible to jobs and neighborhood businesses with smaller lot sizes with a density recommendation of 14 persons per acre. In developing this Plan, some land was found to be unsuitable for industrial uses; however, most of the developable lands have been designated for industrial and employment related uses.

The Plan represents a greater level of detailed planning, site analysis, and setting community goals than was done at the time it was brought into the UGB and Metro 2040 Growth Concept Design designations were applied. Part of the Plan adoption process is to show compliance with Metro UGMFP, specifically Title 11 – Planning For New Urban Areas. Included in the Plan are recommended revisions to the 2040 Growth Concept Design designations based on this greater level of planning. The

Plan compliance is outlined in the separate UGMFP Title 11 Compliance Report. The following 2040 Growth Concept Design Types are proposed:

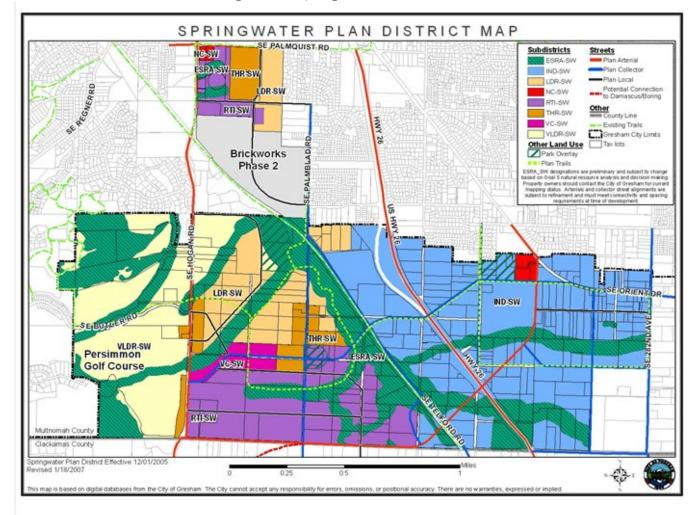


Figure 9 - Springwater Land Use Plan

- The land east of Telford Road and 262nd Avenue will remain as RSIA with two exceptions. One is a small area of sloped land southeast of Palmblad Road/262nd Avenue and Telford Road that is proposed as Low Density Residential and would be Inner Neighborhood. The second is a small commercial area near Orient Drive that is proposed as Neighborhood Commercial and would be Employment. Employment areas include various types of employment and some residential development with limited commercial uses and recommended density of 20 persons per acre.
- The Corridor designation along Hogan Road would remain and would encompass the Village Center along with some of the Townhouse residential sub-district.
- The land generally between Hogan Road and Telford Road/262nd Avenue and just to the south of McNutt Road that is proposed as Office would be Employment.

• The rest of the land, including the Low Density Residential, Village Low Density Residential, and the Townhouse sub-districts that are not on the corridor would be Inner Neighborhood.

Employment and housing capacity estimates are 15,330 jobs and 1,609 dwellings. One hundred and fifty three of the dwellings are located in the "Prior UGB Expansion Area" (see figure 2) in the VLDR-SW sub-district. The rest of dwellings and all of the jobs are located in the "2002 UGB Expansion Area". The following tables illustrate assumptions used arriving at the capacity estimates. The data in these Tables 1, 2, 3 and 4 is supplemented by the additional data for the Brickworks Site as described in Section 4.9 of Volume 1, Appendix 44, Gresham Community Development Plan. The tables should be used together for data relating to the entire Springwater Plan District.

Table 1: Springwater Buildable Land Analysis - Gross Acres by Classification

Plan Sub-District	Plan Data Estimate	Plan Data	Plan Data
ESRA	Prior to UGB Expansion Area 66.2	Estimate 2002 UGB Expansion 304.8	Estimate Total 371.0
Parks		33.6	33.6
VLDR-SW	54.0	43.1	97.1
VLDR-SW (Private Open Space) ¹		105.1	105.1
LDR-SW		99.4	99.4
THR-SW		43.5	43.5
NC-SW		7.4	7.4
VC-SW		23.3	23.3
RTI-SW		106.8	106.8
IND-SW		384.2	384.2
Total Acres	120.1	1,151.3	1,271.5

¹ Comprised entirely of Persimmon Golf Course lands – not expected for development

Table 2: Springwater Buildable Lands Analysis - Gross to Net Assumption

Plan Sub-District	Description	Gross Buildable Acres	Gross to Net Calculation ²	Net Buildable Acres
VLDR-SW (Prior to UGB Expansion Area)	Very Low Density Residential	54.1	22%	42.2
VLDR-SW (2002 UGB Expansion Area)	Very Low Density Residential	43.1	22%	33.6
LDR-SW	Low Density Residential	99.4	22%	77.5
THR-SW	Townhouse Residential	43.5	22%	33.9
NC-SW	Neighborhood Commercial	7.4	22%	5.8
VC-SW	Village Commercial (mixed use)	23.3	22%	18.2
RTI-SW	Industrial (office buildings)	106.8	22%	83.2
IND-SW	RSIA Industrial	384.2	22%	299.7
Total Acres		761.9		594.3

² Gross-To-Net of 22% is based on the 25% standard presented by Metro in the 2002-2022 Urban Growth Report: A Residential Land Need Analysis Final Report – December 2002 Page 20 Appendix A, Item #3, Ordinance 02-969. The 3% discount represents land deducted in Table 1 to account for parks.

Table 3: Springwater Buildable Land Analysis - Density Assumptions

Village in Residential	70%							
Total	594.3				1,609			15,330
					(216)	Village capacity requirement	beyond	
					1,825			
IND-SW	299.7	0		0.35		4,568,860.3	500	9,138
RTI-SW	83.3	0		0.55		1,995,797.2	350	5,702
VC-SW (Employment Portion)	5.5	0		0.50		118,820.8	350	339
VC-SW ³	12.7	0	1,000	0.71	396		0	
NC-SW	5.8	0		0.33		83,316.7	550	151
THR-SW	33.9	2,500		N/A	591		0	
LDR-SW	77.5	6,000		N/A	563		0	
VLDR-SW (2002 UGB Expansion Area)	33.6	12,000		N/A	122		0	
VLDR-SW (Prior to UGB Expansion Area)	42.2	12,000		N/A	153		0	
		Lot Size	Unit ³	Ratio		Square Feet	Employee	
Plan Sub-District	Net Buildable Acres	Assumed Residential	Assumed Square Feet Per	Assumed Floor Area	Dwelling Units	Employment Land Building	Square Feet Per	Jobs

Village in Residential 70%

Village in Employment 30%

³ Unit size applies only to potential capacity for mixed-use housing development

Table 4: Springwater Buildable Lands Analysis – Summary of Development Capacity

New Dwelling Capacity	Net DU Per Residential Acre	Net Residential Land Acres	Dwelling Units
VLDR-SW (Prior to UGB Expansion Area)	3.63	42.20	153
VLDR-SW (2002 UGB Expansion Area)	3.63	33.62	122
LDR-SW	7.26	77.55	563
THR-SW	17.42	33.93	591
VC-SW		NA = MU Land ⁴	180
Total New Units			1,609
New Net Residential Land Acres			
Dwelling Units per New Residential Builda	8.6 ⁵		
New Job Capacity			
NC-SW			151
VC-SW (Employment Portion)			339
RTI-SW			5,702
IND-SW			9,138
Total Job Capacity	15,330		
Total Job Capacity			

The CWG adopted a series of goals that were used in evaluating the scenarios and creating the Concept Plan and the Springwater Plan District. The goal for the overall community was:

Create a Community

The Springwater Community shall be an economically and environmentally sustainable community. The primary focus of the plan will be on providing a high number of industrial and industrial related jobs that enhance the economic viability of Gresham, the greater East County region and its citizens. Industrial and employment lands will be complemented with a village center and housing and will be carefully integrated with the upper Johnson Creek system. Sustainable "green" building and

⁴ The residential component of the mixed-use village will be stipulated in the master plan requirement for certainty of capacity.

⁵ For 2002 UGB Expansion area, the dwelling units capacity is 1,456; the net residential land acreage is 145.1; and the dwelling units per net residential acre is 10.04.

development practices will enhance the community's unique character, while supporting the protection and restoration of the area's natural resources.

(Amended by Ordinance 1634 effective 1/18/07)

4.2.2 Industrial Lands

4.2.2.1 Background

The major goal of the Springwater Community Plan is to develop new land for future employment, primarily for specific targeted industries. This is consistent with the regional and local goals of improving the jobs-housing balance in east Multnomah County, and also of improving the region's competitiveness and supply of land for economic growth.

To comply with Metro UGMFP Title 11, Gresham's planning for Springwater must include:

Provision for sufficient commercial and industrial development for the needs of the area to be developed for the needs of the area to be development consistent with 2040 Growth Design types.

The CWG adopted a series of goals that were used in evaluating the scenarios and creating the Concept Plan and the Springwater Plan District. The goal for industrial and employment lands was:

Economic Development

The Springwater Community shall provide industrial land that will generate a variety of family- wage job opportunities. Job creation is aimed at correcting the imbalance between the number of households and the number of jobs in the East Metro region and increasing the City's economic strength. The plan will actively encourage businesses with an interest in sustainability and protecting the community's rich natural resources. Springwater will include a village center that can serve residents, employees and businesses.

The following are some of the major issues that were considered in the urban plan for industrial and employment lands in Springwater:

4.2.2.2 Summary of the Major Issues

Fulfilling the expected role of the Springwater area for regional and City employment

In addition to the area being identified for industrial land, a Springwater project target of approximately 15,000 jobs was set. A goal of the Plan is to help achieve the jobs-housing balance generally experienced in the region. If at least 15,000 jobs can be located in Springwater, east Multnomah County's jobs-housing balance would rise from the current 1.1 jobs per household to 1.5 jobs per household, greatly improving regional transportation performance, and reducing commute times for Gresham residents.

Creating an area that is attractive for targeted industries and other employment

A number of amenities that will be attractive to targeted industries are planned. This includes a Village Center that will serve as a gather place for nearby employees and residents as well as support services.

It also includes an interconnected system of trails and open spaces that will be a transportation corridor and a recreational opportunity for employees and nearby residents. In addition, a neighborhood commercial area adjacent to a community park has been located in the northeast area between 267th Avenue and Orient Drive. Together these serve both the residents of the eastern part of the city and the employees that desire either convenient retail services, or recreation opportunities (such as ball fields).

Identifying the best areas for the targeted industries to locate

Generally the constraints to development for employment uses were used to decide the extent of the industrial (RSIA) sub-district and the research and technology industrial (office buildings) sub-district. Factors in making this decision were slope, streams, and other topographic concerns. Additionally access and visibility to an improved Highway 26 and planned arterial and collectors were considered. The flattest and most accessible and visible sites were designated for industrial use. These sites are generally between Johnson Creek to the west and the Springwater (UGB) boundary to the east. The area generally between Hogan Road and Johnson Creek and south of McNutt Road has some slope and access concerns so that it is suitable for research and technology industrial development in office buildings rather than the large industrial sites planned on the east side of Johnson Creek (Telford Road).

Developing this area while meeting the high environmental standards included in the Plan

A key attraction and goal for Springwater and especially the industrial and employment development is sustainable design. Springwater development can enhance the sensitive environmental areas and the Johnson Creek watershed by using stormwater management techniques that mimic the natural hydraulic system. Other sustainable techniques will include landscaping that maximizes plantings that are adapted to the climate and the use of LEED building techniques. Future actions will include developing programs to attract eco-park industries, waste stream recycling, on-site energy generation and other Natural Step programs.

4.2.2.3 Summary of the Plan Element

The Plan designates about 70% of the gross buildable lands of the site for industrial and related employment uses. Two sub-districts form the bulk of the plan district and lands for industrial and related employment jobs - Industrial-SW (IND-SW) and Research and Technology Industrial-SW (RTI-SW). Both use the North American Industrial Classification System (NAICS) as the use definition. This provides a detailed and standardized way to identify permitted and prohibited uses. On the east side, a single, industrial land use designation (IND-SW) was used rather than the two designations (large site industrial/small site industrial) included in the Concept Plan in order to maximize the Plan's ability to be responsive to market drivers while meeting the intent of Metro's expectations for large site industrial development. Research and Technology Industrial (RTI-SW) was used rather than the office designation in the Concept Plan in order to better describe it as an industrial district that occurs in office buildings.

Industrial-SW (IND-SW)

This sub-district provides a wide range of uses, including all the targeted industries such as advance materials, specialized software applications, recreational equipment and technology, and corporate headquarters as well as many traditional industrial uses. The prohibited uses include those that are heavy, traditional industrial uses (tanneries, metals manufacturing, chemical plants). Large format retail is restricted to ensure the availability and vitality of the lands for industrial uses. Warehousing and distribution are permitted only as accessory uses and for no more than 20 percent of the site. Limits are placed on retail commercial and professional services that cater to daily customers by limiting such uses to no more than 3,000 square feet for a single use, and to no more than 20,000 square feet for multiple uses in single building or multiple buildings that are part of the same development project.

Research and Technology Industrial-SW (RTI-SW)

This sub-district is intended to provide industrial and related employment opportunities in office buildings. Primary uses include knowledge-based industries (graphic communications, creative services), research and development facilities, professional services primarily serving industrial businesses and workers, and medical facilities. The design will create pedestrian friendly areas and utilize green development practices. Development can take advantage of the views and access to creeks in the area. Its proximity to the Springwater Trail, Village Center, and Village Center Loop trail provides amenities. Limits are placed on retail commercial and professional services that cater to daily customers by limiting such uses to no more than 5,000 square feet for a single use, and to no more than 20,000 square feet for multiple uses in single building or multiple buildings that are part of the same development project.

4.2.3 Village Center and Commercial Lands

4.2.3.1 Background

The need for a Village Center comes from a desire to deliver a high degree of amenities to the industrial employees by providing a place for commercial and retails services to gather and to live. These employees will need commercial services, and generally have the ability to work in an environment that meets many of their daily needs. In addition a small Neighborhood Commercial site will be located adjacent to the Industrial-SW sub-district and provide for daily needs of nearby employees and residents to the north.

To comply with Metro UGMFP Title 11, Gresham's planning for Springwater must include:

Provision for sufficient commercial and industrial development for the needs of the area to be developed for the needs of the area to be development consistent with 2040 Growth Design types.

The CWG adopted a series of goals that were used in evaluating the scenarios and creating the Concept Plan and the Springwater Plan District. The goal for commercial lands was:

Economic Development

The Springwater Community shall provide industrial land that will generate a variety of family- wage job opportunities. Job creation is aimed at correcting the imbalance between the number of households and the number of jobs in the East Metro region and increasing the City's economic strength. The plan will actively encourage businesses with an interest in sustainability and protecting the community's rich natural resources. Springwater will include a village center that can serve residents, employees, and businesses.

The following are some of the major issues that were considered in the urban plan for industrial and employment lands in Springwater:

4.2.3.2 Summary of the Major Issues

The following is a summary of the major issues associated with the development of the Village Center and Neighborhood Commercial.

Develop it to provide day-to-day services for residents to the north and east, and off site as well

Future housing as well as existing housing nearby needs a neighborhood retail center for everyday needs such as groceries, personal services, and other neighborhood uses. The Village Center should be close by, within walking distance. The Village Center is also easily accessed by the employment areas to the east using trails and roadways. An additional Neighborhood Commercial area is needed near the Industrial district but should be located away from 282nd Avenue to avoid conflict with rural commercial uses and the rural arterial street in unincorporated Multnomah County adjacent to the east of Springwater.

Provide for a variety of small-scale retail and upper-floor residential uses in a mixed-use environment and size the Village Center so that it will not compete with the larger Town Centers to the west and south

One of the key issues in designing a Village Center is that it not compete for customers with the Gresham Regional Center and the planned Damascus and Pleasant Valley Town Centers. To meet the day-to-day needs of residents and the commercial service and entertainment needs of employees, the development program conceived was for one to three-stories, mixed-use buildings, and a small urban grocery store. This Village Center can be located on only 15 acres of land.

Design an area that is appealing to walk in, and provides social gathering places on its wide sidewalks. Design a district that encourages sidewalk uses such as outdoor eating and limited marketing including a "Main Street" design with ample on street parking.

The urban design concept for the Village Neighborhood is integrated with the nearby residential neighborhood to the north and the employment/office area to the south. The design is centered on a pedestrian friendly main street, with the buildings located close to the sidewalk. In order to reduce the size of parking lots, to provide a shared parking resource, and to develop an active street life, the main street is conceived as a broad boulevard with ample on street parking, with both curbside and median parking. Bike lanes are incorporated to enhance opportunities for multi-modal transportation.

Maximize views of Mt. Hood

The small, walkable Village Center was conceived on a site that is between the employment and housing areas. It is located on top of a small hill, and has excellent views of Mt. Hood.

4.2.3.3 Summary of the Plan Element

Village Center-SW (VC-SW)

This sub-district is intended to be gathering place for employees and residents of Springwater. It will contain a mix of retail, office, and civic uses, and housing opportunities in a pedestrian oriented area. It will serve the daily needs of the local neighborhood and the adjacent employment areas. It shall be served by a multi-modal transportation system with good access by vehicular, pedestrian, bicycle, and when appropriate, transit traffic.

Neighborhood Commercial-SW (NC-SW)

This sub-district is to provide for small to medium sized shopping and service facilities and limited office uses adjacent to the existing residential neighborhoods to the north and the adjacent planned industrial district. It is located at the intersection of planned arterial and a collector street.

4.2.4 Residential Lands

4.3.4.1 Background

The Springwater area was brought into the UGB primarily for employment uses; however, residential uses were intended west of Hogan Road. The planning process found that some areas east of Hogan Road were better suited for residential development. The planning process also found that housing was needed to support the Village Center and the large industrial and employment areas. The areas selected for residential uses are generally less suitable for industrial and office development. They often have significant slope and relatively small parcel sizes. Several small creeks flow the residential areas, and they are the least accessible from the planned Highway 26 access points and are more oriented to Hogan Road corridor.

A portion of the site is very suitable for large lot "estate"-type housing, a housing product that can help attract top executives to Springwater.

The housing element provides workforce housing close to the major employment district. People could work, live, and play in a neighborhood designed around the area's natural amenities – Johnson Creek and its tributaries. The extensive trail and park system provide for recreation, and also make walking to work in the employment areas not only feasible but very pleasant. This adds an amenity to employers and employees that increases the livability of the area, and will help with the marketing of the employment areas.

To comply with Metro UGMFP Title 11, Gresham's planning for Springwater must address "provisions for residential densities", "measures that will provide a diversity of housing stock that will fulfill needed housing, and "demonstration of affordable housing".

The CWG adopted a series of goals that were used in evaluating the scenarios and creating the Concept Plan and the Springwater Plan District. The goal for residential lands was:

<u>Livability</u>

The Springwater Community shall have a high quality of life. This will be accomplished through compact and sustainable development; a range of housing choices; walkable neighborhoods; access to natural resource areas and open spaces for employees in the community; preservation of natural resources; and, a variety of transportation choices. The community will encompass a village center, or series of village centers that provide needed services for employees and residents in an attractive and human-scale environment. A range of housing choices will be provided within close proximity to services and/or employment areas. Overall, the community shall be a unique environment that creates a sense of place both for residences and businesses, and acts as economic attractor.

The following are some of the major issues that were considered in the urban plan for industrial and employment lands in Springwater:

4.2.4.2 Summary of the Major Issues

The following are the major issues that were addressed in developing the residential component of the plan:

Develop a variety of housing types that take advantage of the varied landscape in this area

Several kinds of homes are anticipated for this area. They are placed in an area that provides opportunities that are well suited to their characteristics.

Large lots with views

Hogan Butte (west of Hogan Road) provides a perfect site for large lots as with slopes ranging from 15% to 25%. The concept is to allow for flexible site development standards at fairly low densities. Large lots also extend on the east side of Hogan Road on the west side of Botefuhr Creek. These areas are adjacent to the existing golf course. Maximum density is 3.6 units per net acre – the lowest current density in Gresham.

Single-Family Residential near creeks

In the less sloped areas east of Hogan Road (and Botefuhr Creek), two small creeks that have extensive natural resources bisect an area of about 108 acres of gross buildable land. This area is rolling terrain, with extensive natural areas and streams. It provides an excellent site for more conventional single-family detached homes. Development densities would be from 5.8 to 7.3 units per net acre. With the extensive protected natural areas associated with the creek, however, the streams will provide an amenity and lower the density of the overall development.

The development pattern envisioned provides a quiet residential area surrounded by creeks, but near the Village center – accessible by an easy walk, on streets or trails.

Townhouse/Small Lot

Small lot single-family home – either attached as a townhouse or detached on a small lot can be located near the Village Center and along the Hogan corridor. The Hogan corridor is planned for regional transit service to support these additional housing options. Density ranges from -12.0 to 15.6 units per net. Design elements can include incorporating common open spaces or greens.

Mixed-use in Village Center

The Village Center can provide for attached residential on upper floors. This can be cost effective either as owner occupied units or as rental units.

Provide opportunities for affordable housing and a variety of housing types, particularly new housing types designed for ownership

The mixed density and size of units, especially the smaller lots coming from the Townhouse and Mixeduse Village, provide attractive affordable options. These designations will enable housing to be developed for a price that the median income can afford.

Ensure quality design, especially in the smaller lot homes and in the mixed-use housing, ensuring that they contribute to a quality neighborhood

The higher density homes have some basic design standards applied in the zoning. Homes on less than 75 feet of width require that alley access to garages be provided. Safe Neighborhood Design Performance Standards also apply. Attached housing and housing on small lots in the Townhome Residential sub-district also have special design standards to ensure that these homes have the requisite open and private space for a successful neighborhood.

Residential variety

As described previously, residential uses were directed primarily to lands less suitable for industrial or employment use, and in sufficient quantity to serve a successful Village Center. Accordingly residential designations have been limited to the northwestern portion of the site. The higher density home sites are located in close proximity to the walkable village, while the larger lots have been targeted for the sloping hillsides and other areas where development impacts should be minimized.

4.2.4.3 Summary of the Plan Element

The plan element resolves these issues with the development of three new sub-districts, which, when combined with the natural area protection in the plan, the park and trail system, and the sustainable development practices, result in the development of a residential area with a high degree of variety and quality.

Very Low Density Residential-SW (VLDR-SW)

This sub-district is designed for the most constrained lands where low-density development will result in less disruption of the landscape. In addition, the areas on the small volcanic butte with views of Mt.

Hood are included, offering the opportunities for larger lots with scenic views. The expected average lot size is 12,000 square feet.

Low Destiny Residential-SW (LDR-SW)

This sub-district permits detached single-family dwellings on an average 6,000 square foot lot. Duplexes are allowed only on corner lots.

Townhouse Residential-SW (THR-SW)

This sub-district is intended to allow for single-family homes on small lots, as small as 3,000 square feet for detached homes, and 2,200 square feet for attached houses. Like the LDR-SW sub-district, each home must be on its own lot, and duplexes are not allowed.

<u>Pedestrian Orientation and Crime Reduction</u>

Gresham has adopted a Safe Neighborhoods Design program that increases casual surveillance of the street by requiring that a number of windows and doors face the street. This has been adopted for the residential sub-districts in Springwater. In addition, alley access is required for lots of less than 75 feet in width.

4.3 Economic Element

The following section describes the background, major issues, and plan elements associated with economic development in Springwater.

4.3.1 Background

Bringing industrial development and family-wage jobs to east Multnomah County was one of the primary drivers for bringing the Springwater area into the UGB. Gresham offers several advantages as an employment center, including a skilled manufacturing workforce, close proximity to the Portland International Airport and regional rail hubs, a respected community college system, and a strong economic development program backed by committed leadership. The Springwater area has scenic views and access to high-end recreational amenities such as the Springwater Corridor Trail, Mt. Hood, and the Columbia River Gorge.

An economic and industrial employment site study, a Village Center study, and a residential housing study were completed to help inform the land use and economic planning for Springwater. They have informed the planning process and helped shape the scenarios and the concept and the final Plan.

The CWG adopted a series of goals that were used in evaluating the scenarios and creating the Concept Plan and the Springwater Plan District. Two of the goals address economic development:

Create a Community

The Springwater Community shall be an economically and environmentally sustainable community. The primary focus of the plan will be on providing a high number of industrial and industrial related jobs that enhance the economic viability of Gresham, the greater East County region and its citizens.

Industrial and employment lands will be complemented with a village center and housing and will be carefully integrated with the upper Johnson Creek system. Sustainable "green" building and development practices will enhance the community's unique character, while supporting the protection and restoration of the area's natural resources.

Economic Development

The Springwater Community shall provide industrial land that will generate a variety of family- wage job opportunities. Job creation is aimed at correcting the imbalance between the number of households and the number of jobs in the East Metro region and increasing the City's economic strength. The plan will actively encourage businesses with an interest in sustainability and protecting the community's rich natural resources. Springwater will include a village center that can serve residents, employees and businesses.

The following are some of the major issues that were considered in the urban plan for economic development in Springwater:

4.3.2 Summary of Major Issues

Industrial Development – Current and Projected Employment Trends

While recent employment growth trends in the region have reflected the recession, economic indicators show that the Portland area is in a good position relative to other urban areas to take advantage of industrial growth as the economy recovers. Furthermore, based on its 2025 forecast, Metro clearly sees the East Multnomah County area emerging as more of a job center than it has been in the past, with the area forecast to gain more than 20,000 jobs in the 2000-2010 period. This is more than one-fifth of all new jobs in Multnomah County and 8 to 9 percent of all new jobs metro wide during the decade. Another 30,000 jobs are anticipated for East Multnomah County over the following 15 years, from 2010 to 2025.

However, Metro's forecast suggests that traditional manufacturing will not be a significant factor in the region's job growth. East Multnomah County currently has less than 5 percent of the metro wide industrial employment, and this share is only projected to rise modestly over the next 20 years. As a percent of total jobs added, industrial employment falls from 1 in every 3 jobs added in the 2000-2005 period (32.3 percent) to roughly 1 in 7 by 2020-2025 (13.7 percent).

In addition to global trends affecting manufacturing expansion in general, one reason for the area's relative lag in anticipated industrial job growth may be its occupational structure. Although Gresham does have a skilled blue-collar labor force, these existing skill sets may not be compatible with the new technology job growth (such as those in advanced processing, and computer and design, for instance) that the metro area – and Gresham – hopes to attract in the coming years.

Land Use Implications

The Portland area industrial vacancy rate is above average for the metro area, and analysis of current trends seems to show sufficient industrial land to support future job growth over the long-term.

However, if industrial jobs are targeted successfully, the demand for industrial land in east Multnomah County could be higher than the regional average. Furthermore, in the short-term, some recent studies indicate that the region's supply of "shovel-ready" land is quite constrained. Therefore, while the region as a whole may not be at a shortage for industrial land in the long-term, large parcels such as those available in Springwater may be successfully marketed for development in the short term.

Target Industries

The team used a combination of quantitative and qualitative methods to identify appropriate industrial targets for Springwater. The target industry list is based on consideration of:

- Existing regional industries and their support services as revealed by an analysis of historical and projected employment patterns in the region and interviews with local economic development and industry professionals
- National growth trends and current market conditions
- A review of published reports and industry cluster studies completed by other researchers and economic development organizations for the region and the state
- The limitations and advantages presented by the Springwater site
- The experience of the project team

The target industries were selected based on existing industry strength in Multnomah County and the Metro region, local industry growth trends higher than those seen nationally, potential to leverage existing research initiatives in the region, ability of the industry to bring high-wage occupations, and the interest of state and local officials in targeting the industry.

Based on this analysis, the target industry list in Table 4 was prepared. Each of these industry targets is profiled in detail in a Target Industry Matrix included in the Reference Documents. For purposes of this table, "Short-term" timeframe refers to 1 to 3 years, "Mid-term" 3 to 5 years, and "Long-term" greater than 5 years.

Table 4 - Summary of Target Industries

Target	Appropriate for Springwater?	Timeframe
Advanced Materials	Yes	Short-term
Medical Devices	Yes	Mid-term
Specialized Software Applications	Yes	Short-term
Forestry & Agricultural Biotechnology	Yes	Mid-term
Nanotechnology	Yes	Long-term
Recreational Equipment/Recreation Technology	Yes	Short-term

Target	Appropriate for Springwater?	Timeframe
Headquarters	Yes	Short-term
Professional Services	Yes	Short-term
Specialty Food Processing	Possible	Short-term
Transportation Equipment/Technology	Possible	Short-term
Logistics	Not Likely	Short-term
Renewable Energy Technology	Yes	Mid-term

Core industries (those companies already established in the region) represent the first tier of economic development opportunity. However, the ability to retain "traditional manufacturing," even if successfully lured to an area, is increasingly unlikely. With increasingly advanced fabrication requirements, manufacturing should be seen in a new light. Industries were once thought of as the working of raw material, but are now a matter of design, process control, and assembly. Therefore, identifying companies employing specialized engineering and advanced manufacturing processes should be part of a successful recruitment strategy for Springwater. Within this broad concept, a few specific industries are worthy of consideration, including medical devices, advanced materials, recreational technology, and specialized software applications.

An additional target, corporate headquarters, is also recommended for the study area. There are several obvious benefits from professional service employment, especially when connected with a corporate center. These include environmental friendliness, highly educated workers, and the prestige factor associated with a corporate "brand." Add to these the potential cluster effect of additional professional activity, such as the need for ancillary services in legal, marketing and accounting activity and the argument becomes stronger.

Portions of the Springwater area are in many ways extraordinarily well suited for a corporate center. The quality golf course, the beauty of the setting, and the availability of housing all come into play. In addition, corporate center recruitment in other parts of the country has resulted in the ability to attract manufacturing, distribution, and commercial development in near proximity. Recruiting a corporate headquarters may prove to be the signature project by which the Springwater study area can become known throughout the State.

Village Center

Workers and residents of the Springwater community will require supporting commercial services. The development of a Village Center is one means for accomplishing this goal. Two important assumptions guided planning for the Village Center:

• The design of the Village Center should meet the needs of future area industries, businesses and residents, as well as nearby existing urban and rural residents. It should not compete

directly with existing retail centers in the Gresham area, such as Historic Downtown, the Rockwood Town Center and planned new areas such as the Pleasant Valley Town Center.

• The Village Center should be a walkable, mixed-use district, including medium-density housing, retail and commercial areas.

An assessment was made of the current retail environment in Gresham and the broader region, and of national data on shopping center characteristics to develop an understanding of uses typically found in neighborhood-serving retail areas. There was an evaluation of whether projected population growth in east Multnomah County and expected increases in retail spending would be sufficient to support a Village Center.

The market assessment indicates sufficient demand in east Multnomah County to support the retail portion of the proposed Village Center. The analysis of market demand, coupled with the City's vision for the area, and Metro's regulations governing neighborhood-serving retail developments⁴, suggests that an incremental, long-term build-out of the Village Center may be the best strategy for serving the needs of future area industries, businesses, and residents, as well as nearby existing urban and rural residents. The use of an incremental build-out plan would allow specific phases that could be triggered by certain population and employment thresholds.

Residential

Springwater was envisioned as a community in which people could live, work, and play. Accomplishing this vision requires some level of housing. As part of the planning process the characteristics of housing needed for the Springwater community and crafting an overall strategy for housing within the area were assessed.

Based on the average number of jobs per household in the region, it would take more than 10,000 households to provide the targeted 15,000 employees in Springwater. While some of these jobs could be filled by current residents of Gresham and Springwater or residents of nearby communities such as Pleasant Valley, it is unlikely that all of them would be. Furthermore, one of the key planning requirements was that the commercial and retail services in Springwater would not compete with adjacent centers. For Springwater's commercial and retail services to be self-supporting, a minimum population of approximately 3,000 people is required. While some of the support for the Village Center may come from outside Springwater, it is difficult to estimate the extent to which existing residents would help support the Village Center. Both of these issues point to the need, and capability, of Springwater to support a certain level of housing.

Housing demand within Springwater is likely to be driven to some extent by the industry targets chosen and the City's success in attracting specific companies to the area. However, given the City's

-

⁴ The Metro Code does not yet provide density recommendations for the Village Center design type. However, an appropriate target would be 25-30 people per acre. This figure is less than the 39 to 40 people per acre recommended under Title 3.07.170 for the Main Street and Town Center design types, respectively, but above the 20 person per acre for Employment Areas. This level of density should accommodate the housing and employment generated by a mixed-used development.

goals and the characteristics of the property, the team views some executive housing as a logical strategy for Springwater. The topography of the site, particularly the buttes on the western edge, and the abundant natural features make it an appealing site for high-end residential development. Existing amenities, such as the Persimmon Golf Course and access to Mt. Hood, make the area attractive to outdoor enthusiasts. With the right mix of uses and scale, the Village Center development could be an important element in creating the "complete environment" for corporate executives and upper-level management.

4.3.3 Summary of Challenges

There are several challenges associated with economic development in Springwater.

Interstate Access

Perhaps the most significant drawback of the Springwater area for many industrial uses is the lack of interstate access. The property is served primarily by US 26, which currently does not offer direct connection to either I-84 or I-205. Scheduled improvements contained in Metro's regional transportation plan, including plans to improve the linkage with both interstates from US 26, will improve access to the area. Businesses with a strong distribution/warehousing component will likely look for sites that are better connected to the region's transportation infrastructure. On the other hand, many businesses such as the recreation technology group, particularly those start up businesses with small component products, are minimally dependent on interstate access.

The transportation network will be significantly improved over time as the results of the concurrent North-South Transportation Corridor Study and the Damascus/Boring Concept Plan work for the area to the south of Springwater are implemented. These studies will result in recommendations that will provide more direct linkages to both I-84 to the north and to I-205 to the south and west through the Damascus area.

Land Assembly

Land assembly will also be a significant challenge for very large-scale industrial development. An analysis of tax lot value per acre revealed a few areas where land assembly would be important for near-term marketing of sites. These are generally areas where there are smaller lots, many with improvements such as existing residences already on the parcel, and where owners may feel less motivated to sell. In more general terms, the number of parcels also creates challenges for land assembly - the more owners involved, the more complicated the process.

There are several examples of property owners agreements, and new ones can be created, which can be effective in land assembly, and in both giving more control to a group of property owners and in providing a simpler negotiations and potential purchase process for a potential buyer/end user. A Real Estate Investment Trust (REIT) is one of those entities, which could be explored to achieve these goals.

The City has identified this issue and has taken some steps, such as a "Brokers Forum", to help property owners in the Springwater area to consider this issue as it relates to future sale of properties.

A second forum will be scheduled focusing on the land assembly strategies that property owners may want to consider. Ongoing work may be needed in this area to overcome the challenge.

Recruitment

Recruitment of technology-related companies is likely to be hampered by a number of issues. In the short-term, Springwater faces competition from existing vacant industrial property in the Metro area, particularly for tech-related space. In addition to existing sites in the Portland region, the feasibility of attracting certain high-tech companies and prominent industrial developers to Springwater is complicated by competition from other metropolitan areas in the Northwest, primarily the Puget Sound. Finally, the state's relatively low ranking in terms of federal research and development funding suggests a challenge for technology-related recruitment. However, the development of signature research centers, such as the new MMD Signature Research Center and the collaboration between Hewlett Packard and Oregon's higher educational infrastructure, indicates the leadership's willingness to address some of these challenges. Some industry groups such as recreation technology where an individual may be marketing his or her own "invention" or idea for an improved product, or is in fact, marketing the idea itself, are well suited as short-term recruitment targets.

There are also existing significant efforts on a statewide economic development level which would be natural venues for Springwater recruitment. The State's emphasis on the official list of "shovel-ready" sites for potential new industrial recruitments would provide a broad forum and exposure for sites in Springwater once the planning and annexations have been completed.

4.3.4 Summary of Proposed Plan Element

The information gained through the Village Center, residential, and economic and employment industrial site studies were used to help develop the land use allocations that were used in the scenarios and the selected Concept Plan for Springwater. However, this is just the start of the economic development effort. Implementing the plan will require an effective recruiting and marketing program to ensure that the Plan can be carried forward as intended. This section focuses on the marketing and recruiting strategy necessary to attract economic development to Springwater.

In light of the competitive nature of industrial recruitment and Springwater's challenges, City leaders will need to be innovative and flexible in their approach to developing the area, both in terms of the targets selected and the incentives offered.

Flexibility and innovation in terms of the targets selected means that the City must not limit its recruitment efforts to the manufacturing sector. While these jobs were once seen as the primary drivers of the economy because they paid high wages and served non-local demand, this notion is outdated. As the country transitions to a service-oriented economy, there are many high-end business and professional services that pay wages above that of manufacturing and are exporters of their services, thereby also bringing in outside dollars. Furthermore, global trends suggest that many traditional manufacturing industries are poor targets for expansion. This is due to the diminishing

number of such firms in the U.S. and the intense competition among jurisdictions to attract those companies that remain on-shore.

The City may be in a good position to take maximum advantage of the unique opportunities in the Springwater area for professional and technical services, which may not otherwise be attracted to a more traditional historic downtown setting, and which may not be suited to some of the RSIA lands.

Flexibility and innovation in terms of incentives offered means that the City must identify specific actions that can serve as a stimulus for the private sector. Current trends, including the region's high vacancy rates, suggest that market demand will not bring Springwater to the attention of developers for a number of years. Providing developer incentives, such as road improvements, sewer and water lines, utilities, as well as non-traditional infrastructure such as cable and wireless connectivity, landscaping, signage, and other scenic enhancements could help move Springwater up the list.

Recruitment Team

One of the first steps in marketing Springwater is developing a recruitment team including representation from the City, the development community, local residents and neighborhood associations affected by the City's plans, and business leaders from the region with specific areas of expertise related to marketing or to the industries being recruited.

As with any economic development effort, it is essential that barriers to a successful strategy be made as clear as possible. One barrier to marketing Springwater is that, for the most part, specific industrial and commercial sites do not have clearly defined individual ownership. As a result, the promotion of those sites may simply drive up land prices and make acquisition more difficult. Infrastructure requirements (especially road and highway access) and site preparation (including run-off issues and related environmental concerns) compound this problem regardless of how the land is zoned.

The City should begin addressing these issues by conducting a parcel-level inventory for all land within industrial and commercially zoned tracts of Springwater. This inventory should result in the creation of "land briefs" for each parcel that describes all available information on the property including ownership, assessed valuation, current sales listing and pricing, and available infrastructure.

In addition to the parcel inventory, the City should prepare a list of brokers and owners and establish a meeting schedule with those brokers and owners to ascertain interest levels in selling the land. Since the land will be zoned industrial-commercial, it should be in the interest of sellers to work with the community both in the sale and assembly of land. City supported infrastructure improvements will most likely be the strongest incentive both for businesses to locate there and for owners to sell at reasonable costs. These steps should be undertaken before any formal marketing or promotion is undertaken. To initiate an actual campaign before there is definitive understanding of what land is available (and at what level of service) could seriously compromise the Springwater development effort.

Target Market

The primary purpose of economic development marketing is to generate interest in an area from companies with expansion or relocation plans. However, economic development marketing must also focus on attracting workers to the region. To do so, the City will need to clearly differentiate Springwater from its competitors, both regionally and nationally, and provide focus to the community's efforts.

One important yet often overlooked audience is the people and businesses that are already in Gresham. These people have made some level of investment in the city already. They are also the ones who represent the city on a daily basis and who can best tell the Gresham story to the outside world. Building awareness locally among the region's business leadership that the community is dedicated to advancing business opportunities is another key step. Other significant groups include employers in the targeted industries, major allies (such as state and regional economic development organizations, institutions of higher education), members of the media, and site location consultants.

Springwater and other key sites should be promoted through a combination of partner advertising, public relations, and networking. An important decision point for this action is whether the City should hire a professional marketing firm to assist it. While this approach has obvious benefits, it should not be undertaken until the development community and, if possible, major employers have had an opportunity to comment on the sites.

Incentives

The successful recruitment of corporations, as well as high profile start-ups, always involves some form of public inducement. In fact, incentive packages now typically involve multiple units of government. In broad terms, the degree to which incentives tie back to the economic well-being of the community affects the degree to which their use can be defended. For example, infrastructure improvements are tangible assets a City can draw upon even if the business does not achieve its goals. Direct cash subsidies represent the opposite end of the spectrum.

In the case of Springwater, incentives should be made available to developers and businesses that conform to the broad goals of the project, and should be developed in conjunction with the State when possible. Potential incentives include:

- Infrastructure (developer-oriented) Roads, road improvements, sewer and water lines, utilities, and other traditional and non-traditional infrastructure (such as cable and wireless connectivity, as well as landscaping, signage, and other scenic enhancements) may be candidates for incentives. In a broad sense, these can be subsumed under a tax increment financing (TIF) or tax increment reinvestment zone (TIRZ) program.
- Tax abatements Tax increment financing is unlikely to be a viable tool in a greenfield
 development such as Springwater. Graduated tax forgiveness for capital intensive businesses,
 however, should be an option. Proposed changes to the state's Strategic Investment Program
 (SIP) may make this incentive an important tool, particularly if Springwater becomes a

designated zone under the program. An additional related incentive is the state's lack of sales tax.

- Developer support It is reasonable to expect that the initial marketing and recruitment of businesses will be conducted in tandem with the development community. Marketing assistance, both from a technical as well as a financial standpoint, should be available to the developers.
- Promotions In addition to joint marketing with developers, the City should actively promote
 Springwater sites in its overall economic development efforts. The same should be true of the
 State and the Portland metropolitan area (including the Portland Development Commission,
 Regional Partners, and Metro).
- Industry-specific If Gresham is to be successful in attracting companies in emerging industries
 or advanced technologies to Springwater, the State would need to be aggressive in providing
 tax incentives that encourage investment and aid capital formation. Ideal targets such as
 biotechnology or nanotechnology would almost certainly require significant state incentives,
 and marketing to reach these targets would also have to be a joint effort. The marketing
 package should address the question of incentives, based on the State's available resources.
 These include:
 - Tax incentives that encourage investment (such as capital gains tax cuts; tax credit transferability; research and development tax credits; and investment tax credits)
 - Government programs that encourage capital formation (such as capital access funds; targeted pension fund investments; incubators or other means of shared facilities; and loan programs targeted for the mid-level or clinical trials stage of product development)
 - o Indirect assistance (such as legal support from the City to developers, builders and target industry representatives; off-budget financing, such as lease arrangements and land swaps; and planning and zoning related bonuses for conforming uses)

Sustainability

There is significant interest in the region in progressing Springwater as a sustainable community. This positioning could take several forms. Some level of sustainability will be achieved through the development standards adopted for Springwater. Additional incentives could be provided by developing an outreach program to inform developers of the benefits of green building practices. A Developer's Forum could be used to promote green site development and building practices by educating local developers about the benefits, preferably through the use of local examples (e.g., American Honda).

The formation of an eco-industrial park (EIP) at Springwater would be another way to incorporate sustainability into the community. The EIP concept entails identifying manufacturing and service companies that would benefit from co-location and collaboration in the management of resources and environmental concerns such as energy, water, and materials management. One promoter of EIPs,

Indigo Development, suggests the following types of companies as targets for this type of facility: "manufacturers using recycled feed stocks; remanufactures of capital or consumer equipment; companies with major supply requirements that could be filled by the outputs of other tenants or plants in the area; users of reclaimed materials and energy by-products or agriculture and aquaculture firms if there is by-product energy or water available to the site." The region's existing metal cluster (primarily small and medium sized companies in plating and steel products) could be considered as a foundation for the development of an EIP in Springwater, or the City could identify other potential industries with synergistic needs through the recruiting process. Such an effort may require developing a more detailed understanding of the industries' manufacturing processes, raw product needs, and waste characteristics than may typically be considered during recruiting.

Third would be the targeting of green companies — those that produce environmentally friendly or "holistic" products (i.e., products that use organically produced materials). There is currently no clear method for identifying such companies as a group, although these types of companies are clearly a growing business sector. Because these companies are responding to a consumer trend that cuts across many different industries, marketing Springwater to environmentally responsible companies may require developing marketing messages that are tailored to each specific industry identified.

While none of these concepts would necessarily change the targeting approach recommended in this document, they do provide a set of criteria that could be applied when deciding among alternatives or in developing the incentive package that would be offered to a particular company.

Land Development

A major land development project is a long and painstaking process. From the community's point of view, managing the process is essential. As a result, organizational issues must be addressed as early as feasible. Other communities often deal with this time consuming effort by forming a development authority or similar commission. This has several advantages, including the ability to communicate clearly with landowners and developers, and to address concerns expressed by neighborhood associations and private individuals. Finally, such an organization provides continuity often lost as a result of elections or staff changes.

City's Role

The City should assess how development can occur and its own role in that process. If it is decided that the public sector should play an active part in developing specific properties, a long-term approach for development is necessary. Possible approaches include:

• Master developer strategy — In this scenario, the City serves as a primary participant. The City acquires land, and then leases or sells land to a private developer and allows that party to develop the land according to pre-approved guidelines. In return, the developer is allowed to realize the long-term revenue streams.

- Cooperative city-developer acquisition Here, the City serves as a facilitator. For instance, a developer agrees to make an investment in a property in return for improvements to the existing physical infrastructure by the city.
- Public/private partnership In this case, the City serves as both a participant and a facilitator. The City could choose to develop a portion of a development on its own or could confer the rights to a property in exchange for certain improvements. In addition, the City could enter into ground leases (short or long-term) with individual landowners as a way of assembling property for development purposes. From a financing and marketing standpoint, long-term ground leasing is more viable for commercial/industrial property, than it is for residential property.
- Private equity models There are many examples of private development in conjunction with
 existing landowners. Individual properties or groups of properties could be optioned by the
 City through an LLC (Limited Liability Company) or REIT for the purpose of assembling the
 property subject to various contingencies. The option holder could then assemble the needed
 properties, obtain the necessary entitlements and financing, and begin to negotiate with future
 tenants/buyers. They would then be in a position to exercise the option to purchase.

Such an approach, encouraged and supported by the City, can function as a useful mechanism for enfranchising landowners who might not otherwise want to sell their land. Under this scenario, landowners would retain ownership of the land while allowing development to occur according to established "preferred uses." In other words, through a REIT or similar mechanism, the City could purchase the land, with the underlying landowners holding shares in the REIT. This innovative land assembly tool allows landowners to participate in the overall economic growth of the district, while providing a defined mechanism for purchasing and selling land within the REIT.

Closely related to this model are quasi-private corporations such as the Milwaukee Economic Development Corporation. While it remains private, it is non-profit and works closely with the municipality to see that development occurs in way beneficial to the city. Additional closely related options include:

- Development Agreements. While not traditionally used as a land assembly tool in Oregon, ORS 94.504 et seq., provides a statutory mechanism for cities and counties to enter into development agreements with persons having legal or equitable interests in real property to facilitate development of that property. A development agreement could be used to assemble land, seek entitlements, and market the property based upon the terms of a development agreement approved by the governing body of the city or county involved.
- *Urban Renewal/Tax Increment Financing*. ORS Chapter 457 defines the urban renewal and tax increment financing powers of a city, under state law. Under this scenario, the City would form an urban renewal agency, area and plan, which would allow the agency to sell bonds to acquire and develop property in the district. The bonds would be financed by the property taxes attributable to the increased value of property within the district, over the life of the urban

renewal plan. The agency would have the power to assemble, plan for, clear, acquire, rehabilitate and develop property within the urban renewal district, as provided for in the plan.

Financing Considerations

The Springwater project must be of financial benefit for the City. Monies lost through typical planned unit (housing) developments can be regained through a project in which commercial and industrial properties carry the cost of services. This is also true of housing development that exceeds the breakeven point of residential property taxes versus cost of City services.

Since the financial viability of cities is always of concern, the use of tax incentives must be structured with great care. The best way to achieve that goal is to reserve tax abatements for those businesses that meet high standards of wage and capital investment. Typically, this would be in the total number of jobs at 125 percent of the regional median wage, and with significant capital investment.

The timing of development has a specific relationship to its financial performance. The community's goal for Springwater to be a self-sustaining community requires that a broad range of services be made available to residents, employees, and business owners. The presence of services and other amenities, including food and retail services, has a bearing on the appeal to potential homeowners and business location decision-makers. Based on this consideration, the Village Center should be seriously considered as one of the potential initial sites for development.

From a financial standpoint, high-end retail and commercial property envisioned for the area would provide an immediate source of tax revenue. Starting with industrial property, in contrast, would likely delay tax revenues due to the longer timeframe required for industrial recruitment and the potential for any tax abatements to take effect. The Village Center, if properly conceived, can also help to establish an image for Springwater, increasing its desirability as a location for both residential and industrial users.

One tool for spurring investment in a specific site is the inclusion of public uses, such as post offices or City services like police and fire. The advantage of beginning development with those uses (which a community can influence directly) is especially important. The location of a public use in a commercial area, such as the Village Center, can increase the viability of related activity, such as medical and professional services, as well as retail, which would benefit from the traffic generated by the public facility.

4.4 Natural Resources

4.4.1 Background

The Springwater Community has an extensive natural resource system that includes a two-mile section of mainstream Johnson Creek, four miles of major tributaries, and other unique habitats such as the steep slopes of Hogan Butte. The Johnson Creek Watershed Council has characterized one reach of Johnson Creek (JC16) that flows through Springwater as one of the watershed's highest quality reaches.

To comply with Metro UGMFP Title 11 in bringing the Springwater area into the UGB, Gresham's planning for this area must include:

Identification, mapping, and a funding strategy for protecting areas from development due to fish and wildlife habitat protection, water quality enhancement and mitigation, and natural hazards mitigation. A natural resource protection plan to protect fish and wildlife habitat, water quality enhancement areas and natural hazard areas shall be completed as part of the comprehensive plan and zoning for lands added to the Urban Growth Boundary prior to urban development. The plan shall include preliminary cost estimates and funding strategies, including likely financing approaches, for options such as mitigation, site acquisition, restoration, enhancement, or easement dedication to ensure that all significant natural resources are protected.

The Natural Resources Plan must also comply with Metro Ordinance 02-969B, Exhibit M regarding the inclusion of the project area in the UGB, and an IGA between the City of Gresham and Multnomah County establishing guidance for planning for urbanization in Springwater. Specifically, the IGA states that the Springwater Plan shall:

Establish a consistent and comprehensive plan for urban and rural watershed management of stormwater, stream corridors and confluences, and riparian areas for the Upper Johnson Creek Basin (upstream of the 2002 Gresham city limits). Utilize the City's Johnson Creek Master Plan, Metro Goal 5 requirements (which consider the Endangered Species Act, Clean Water Act, and Statewide Goal 5 planning provisions), and habitat protection measures that are at least equivalent in the level of protection to the County's West of Sandy River Rural Area Plan in development of the watershed plan.

The CWG was convened to provide input through the planning effort. Together, the CWG and the project team developed a set of goals and policies that were ultimately adopted by the CWG. The purpose of the goals and policies was to identify the City's intent to accomplish certain results through the Plan. The following goal was adopted for natural resources:

The plan will preserve, protect, and enhance natural resources. It will define, protect, restore and enhance significant natural resources, including stream corridors, wetlands, and forested areas. Resource areas will provide the basis for identifying development constraints as well as serving as open space amenities for the Springwater Community. Resource protection and enhancement will be a shared responsibility of property owners, developers and governments.

The work of the Natural Resource team used this goal as a basis for developing the Environmentally Sensitive Resource Areas (ESRAs). After a thorough inventory of resources in the study area, the work team presented its findings through a series of inventory maps at public meetings. Local residents made additions and corrections to the maps. This information, combined with extensive field studies conducted by the project team, formed the basis for assigning significance levels to each resource in the study area. The final ESRA was determined through an Environmental, Social, Energy, and Economic (ESEE) study to determine where urban development in resource areas should be allowed, limited, or prohibited. The ESRA was replaced in 2020 with Natural Resource Overlay after an updated ESEE.

4.4.2 Summary of Major Issues

The following are the major issues that were addressed in development a natural resources component of the plan:

Inventory

Considerable inventory data was available from Metro, Johnson Creek Watershed Council, Multnomah County, the Oregon Department of Fish and Wildlife (ODFW), and others. However, some of this data needed to be supplemented with field surveys that were conducted by project staff.

Existing Regulatory Issues

In creating a natural resources plan for Springwater, consideration of other programs related to Springwater was necessary. Multnomah County has adopted a protection plan (West of Sandy River Plan) for unincorporated rural Multnomah County including Springwater. A Gresham and Multnomah County adopted agreement is that the Plan will be at least as protective as the West of Sandy River Plan. Metro requirements for water quality, floodplain, and erosion control (Title 3) apply to Springwater. These, however, do not address all natural resource issues. Metro is in the process of creating a regional Goal 5 program. Metro has adopted a Goal 5 Inventory that is included in the Springwater program. To the extent possible consistency with the Metro process was maintained.

Johnson Creek

Nearly two miles of Johnson Creek runs through Springwater flowing west before entering Gresham. Two (16 and 17) of the four Johnson Creek reaches (ODFW stream segments) are exceptional for their high channel complexity, lack of human disturbance, and good fish habitat. NOAA Fisheries considers the main stem of Johnson Creek (including the Springwater section) as critical habitat for Lower Columbia River steelhead and Chinook and it has been listed as essential fish habitat for Coho and Chinook. Oregon DEQ lists Johnson Creek as a water quality limited stream and on the 303(d) lists for various toxins, temperature, and fecal coliform. DEQ is required by the federal Clean Water Act to maintain a list of stream segments that do not meet water quality standards.

Tributaries

Six creeks feed Johnson Creek from the west and one from the east. The creeks are: Hogan Creek; Botefuhr Creek; Brigman Creek; Sunshine Creek; Badge Creek; seasonal Bus and Ops Creeks, and the North Fork Johnson Creek.

Natural Resources Wetland

A local wetland inventory was conducted and six emergent marsh type wetlands were identified to be locally significant. The wetlands total less than six acres and are generally part of larger a wetland, floodplain, and/or forest complex.

Riparian Areas

Riparian areas are essential to wildlife passage, stream bank protection and erosion control, fish and aquatic habitat, and other ecological functions. Some of the Springwater riparian reaches have

relatively intact diverse, mature riparian growth, however many areas lack high quality riparian vegetation. Areas that appear as wide canopy trees in aerial photography hide under-story that has been cleared, with significant stream bank erosion occurring. There are about 430 acres of riparian acres (in the Springwater study area) of which about 14% has been altered, e.g. mowed, cut down or lacking in high quality riparian vegetation.

Wildlife Habitat

Wildlife habitats include woodland and tree groves and riparian wetland complexes. Springwater's mature forests are valuable wildlife areas within the watershed's landscape because of their relatively pristine natures, large patch size, and proximity to the Johnson Creek riparian zone. Forested patches often provided continuous wildlife passages between the major western tributaries and Johnson Creek.

Rural Development and Agricultural Practices

Major issues associated with natural resource planning and enhancements in Springwater are related to the existing rural development and agricultural practices in the area. MacDonald Creek (Badger) has been modified by Telford Road, and urban development at the headwaters of Botefuhr Creek has changed the flow regime of the creek channel. A Himalayan blackberry monoculture has been established in the area west of Hogan Road, and an incised channel has minimized the channel's connectivity to its floodplain. Open (ditched) stormwater systems and failing septic systems contribute negatively to water quality in Johnson Creek and the other tributaries in the study area.

State Goal 5 Natural Resources

In order to protect natural resource values, Statewide Planning Goal 5 and its administrative rules require that jurisdictions complete a natural resource inventory, a determination of resource significance, an analysis of the consequences of resource protection (to the resource and adjacent areas), and develop resource protections standards. This work is one of the major elements in the effort to create an urban industrial and employment district in Springwater.

4.4.3 Summary of Proposed Plan Element

The ESRA forms the green infrastructure around which other Plan elements were developed. The intent of protecting and enhancing the natural resources in Springwater is not only to preserve and protect the natural resources in the area to recognize their contribution to the environmental and ecological health of the watershed and the region, but to maintain these areas as amenities for future employees and residents of Springwater.

Selected characteristics of the ESRA include:

 The ESRA designation is applied to 200 feet from top of bank on both sides of Johnson Creek and associated tree groves, locally significant wetlands, or unique habitats; to locally significant wetlands, to tributary reaches (100 feet from top of bank on both sides) and associated tree groves (within 150 feet of top of bank).

- Wetlands, riparian habitat, and upland habitat offering both opportunities for protection of high value resources and opportunities for enhancement of degraded resources
- Habitat migration routes along the waterways and between the buttes
- Implementation strategies including planning-level project cost, funding strategies, regulatory and incentive options, and enhancement priorities

In addition to defining the ESRA, the team identified key objective elements of the environmentally sensitive resource areas management. These measures are intended to allow the entire planning area to be more ecologically sustainable, to improve the aquatic habitat through healthy streams with cool, clear water, and allow continued wildlife migration within and beyond Springwater. The measures include:

- Restoring the headwater wetlands of McNutt Creek and riparian habitat along the tributaries of Johnson Creek
- Retaining undeveloped land as green wildlife corridors between the buttes and major tributaries of Johnson Creek
- Protecting the mature forests and riparian habitat within the five-creek confluence area in the southeastern part of the study area
- Preserving the integrity of large stands of mature forests such as the Hogan Cedars grove

Specific projects, project costs, and potential funding sources to achieve these objectives are identified in the Springwater Natural Resources Report. The Natural Resource Overlay replaced the ESRA and covered substantially the same area.

4.5 Transportation

4.5.1 Background

A well-planned transportation system is critical to attracting economic development to Springwater and to achieving the area's goals for livability and sustainable development.

Metro UGMFP Title 11 requires "a transportation plan consistent with the applicable provisions of the Regional Transportation Plan" and "the protection of natural resources".

The CWG was convened to provide input through the planning effort. Together, the CWG and the project team developed a set of goals and policies that were ultimately adopted by the CWG. The purpose of the goals and policies was to identify the City of Gresham's intent to accomplish certain results through the Springwater Community Plan. The following goal was adopted for transportation:

The Springwater Community will encompass a well-planned transportation system that supports the Springwater Community Plan, while promoting transit, walking, and bicycling. Good design can avoid the effects of heavy traffic on neighborhood safety and the natural environment. A well-connected transportation system using trails, bicycle routes and a variety of street types reinforces a sense of

community and provides adequate routes for travel. The site should provide good connections to and from the employment areas and the surrounding community, as well as regional freight and transportation centers.

The transportation plan for Springwater was developed in compliance with transportation plans adopted by the State, Metro, Multnomah County, and the City. Guidelines from these entities were used as a primary resource to develop the policy framework for the mobility standards and street spacing set forth in the Springwater Transportation System Plan (TSP). Review of the Gresham and Multnomah County Transportation System Plans also revealed the current street functional class designations for existing streets and highways, any planned pathways or trails, and any planned transportation improvements within or close to the Springwater area that should be included in the basic framework of the new planning area.

4.5.1 Summary of Major Issues

Major issues faced in the transportation planning for Springwater are described below.

Develop a network of arterial and collector streets adequate to serve future growth in Springwater, while protecting environmentally sensitive areas and adjacent neighborhoods and rural areas from the effects of urbanization.

Traffic analysis conducted as part of the update to the Regional Transportation Plan (RTP) demonstrated that future growth in Springwater would likely have widespread effects on the regional transportation system, despite significant improvements to the primary routes serving the area. Springwater's transportation plan must support the land use goals of the community, protect the natural features that define the area, and improve community access by all modes of travel by providing a variety of travel choices.

The availability of alternative arterials and highways leading away from Springwater are limited.

The rural Springwater community today, in general, is adequately served by US 26, and several City and County two-lane arterial roadways. Recurring congestion occurs during peak periods at major intersections along Burnside Road, Hogan Drive, and Powell Boulevard just north of Springwater inside city limits, but delays are within acceptable levels according to City and State standards.

The planned job growth will create much higher demand for regional travel to I-84, I-205, and the future Sunrise Corridor. A long-time need for freight traffic on US 26 has been more direct and reliable routes connecting to I-84 and I-205. On-going work by the City and east Multnomah County communities on a parallel study to the Springwater Master Plan is reconsidering the north / south corridor issue which is identified as a need in the Regional Transportation Plan. A separate study has been conducted to examine options for access to US 26 within Springwater. This study is included in the Reference Documents. Gresham's ongoing participation in these studies is critical to coordinate the studies' evaluations and outcomes with needs for Springwater.

The existing street system is not adequate to serve future growth. Connect Springwater to major streets in Gresham, Pleasant Valley, and Damascus/Boring in a manner that provides alternatives to US 26 while protecting existing neighborhoods from traffic infiltration.

Additional connections and improvements to existing streets are needed to increase access from Springwater to other parts of the region. However, evaluation of appropriate north/south street connections needs to address the potential impact of traffic generated in Springwater area on adjacent neighborhoods. The Plan must balance the need to provide appropriate connectivity between Springwater and the surrounding neighborhoods while minimizing "through" traffic from Springwater to residential Gresham neighborhoods and maintaining a "hard urban edge" at the eastern boundary of the community as required by Gresham's intergovernmental agreement with Multnomah County.

US 26 Concept Design and Access Plan study. The City with the Oregon Department of Transportation analyzed and created a design and access plan for the Springwater segment of US 26 in order to support the Springwater Plan. This plan identifies US 26 improvements for traffic, freight, transit, and pedestrian travel that will be needed to support the land uses planned for Springwater.

4.5.3 Summary of Proposed Plan Element

Key features of the transportation element of the Plan are:

- Create a network of arterial, collector, neighborhood, connector, and local streets that accommodate travel demands and provide multiple routes for travel. Key new street extensions and connections include:
 - One (or two) new east-west arterial connections from 242nd Avenue to Telford Road between Rugg Road and 252nd Avenue
 - Phased improvements to provide access to US 26, including a new at-grade controlled intersection in the northern part of Springwater (intersection with a new collector) that ultimately will be a grade separated bridge crossing after an interchange with an new arterial is constructed at the southern part of Springwater
 - A new street connection to Orient Drive around the east side of the existing Gresham neighborhoods
- Upgrade existing streets and design all new streets to accommodate biking and walking, with special pedestrian amenities on transit streets. Upgrade intersections with safety issues identified as part of the inventory work.
- Provide regional and community transit service on key roads in Springwater, with direct connections to Gresham, Sandy, Clackamas regional center, Damascus, the Columbia Corridor, and downtown Portland. Transit streets include 242nd Avenue, Orient Drive, and US 26.
- Provide a logical and connected street system that connects directly to community destinations while also avoiding the NRO where possible. Plan for a local street system that complements

the arterial and collector street system and meets regional connectivity requirements within the residential areas of the plan.

- Provide for direct and convenient access to employment centers that lead to regional facilities, and reduce the possibility of traffic intrusions into neighborhood and rural areas.
- Use Green Street designs that are an integral part of the stormwater management system and provide walkable, tree lined streets.
- Plan for a long-term arterial connection from Hogan Road to US 26 north of the Springwater Corridor Trail, to serve long-term regional mobility needs.
- Implement a Transit Plan that includes a primary transit route on Hogan as well as secondary and neighborhood circulation routes.

4.6 Sustainable Development

4.6.1 Background

The City's goal for Springwater is to develop an economically, environmentally, and socially sustainable community. Providing sustainable development will help integrate the quality of life with the quality of the community that develops as Springwater is urbanized and annexed. The philosophy of sustainable development starts at the community planning level and continues through the design and construction of individual buildings. Each element along the continuum from community to structure is critical to this systematic model. This approach seeks to balance the use of natural resources with the creation of spaces and places needed to meet the community's social, functional, and economic needs.

Early in development of the Plan, a Community Working Group (CWG) was convened to provide input through the planning effort. Together, the CWG and the project team developed a set of goals and policies that were ultimately adopted by the CWG. The purpose of the goals and policies was to identify the intent of the City to accomplish certain results through the Plan. The following goal was adopted for sustainability:

The Springwater Community shall foster sustainability through encouraging businesses, industries and homes that are designed and built with good environmental stewardship. This shall be accomplished through green practices that provide for energy efficiency, water conservation, reduced pollution, and avoid environmentally harmful materials and processes. The Springwater Community strives to be a model for successful sustainable industrial development. Development shall also preserve, restore, and enhance natural resources by meeting or exceeding local and regional standards. Land uses, transportation systems and natural resources shall be carefully integrated and balanced.

4.6.1 Summary of Major Issues

The following are some of the major issues that were considered in planning for sustainable development in Springwater. These issues represent the full range of sustainable development opportunities, from the community level to the building level.

Economic Development

Positioning Springwater as a sustainable community can take several approaches, all of which should be considered during implementation of the Plan.

- Targeting companies that produce environmentally-friendly or holistic products
- Targeting groups of industries that would benefit from co-location and collaboration in the management of resources and environmental concerns such as energy, water, and materials management
- Promoting or requiring green building practices for industrial, commercial, and residential
 development. The U.S. Green Building Council's Leadership in Energy and Environmental Design
 (LEED) Green Building Rating System includes standards for building construction and operation
 that aim to improve occupant wellbeing, environmental performance, and economic returns of
 buildings. The LEED program uses both established and innovative practices, standards, and
 technologies to improve the environment for building occupants and minimize the impact of
 building construction. Incorporating elements of the LEED program in the Springwater code and
 supporting developer participation in the U.S. Green Building Council's LEED Program will result
 in a more sustainable built environment in Springwater, as well as supporting other
 sustainability goals.

Site Development Practice

Green site development practices are implemented through a combination of techniques that minimize the impact of development on the natural areas and surrounding communities. Green site development incorporates the following elements:

- Stormwater Management. The high level of industrial and urban development planned for Springwater will increase stormwater runoff and pollutant load beyond what is currently experienced. Green or low impact development uses a system of landscaping features that treat and infiltrate stormwater on the development site instead of using a traditional piped collection and conveyance system. Stormwater that is not managed on individual sites will be conveyed using Green Street swales rather than a conventional piped system. The benefit of green development is that it minimizes the production of stormwater runoff and manages it close to the source. These practices mimic the natural hydrology of the area, minimizing erosion and enhancing water quality in the streams. Green development practices include the following:
 - Minimizing impervious surface coverage
 - Using eco-roofs to absorb precipitation and reduce runoff from developed areas.
 - Maximizing tree canopy through preserving and planting trees in landscaped areas and parking lots, on residential property, in street medians, and in neighborhood and community parks

- Using onsite stormwater treatment techniques such as bioswales and landscape planters.
- Using Green Streets for all streets that do not have a high level of on-street parking (as in the Village Center).
- Xeriscape Landscaping. Xeriscape landscaping promotes water conservation by minimizing the
 amount of native vegetation removed, limiting new vegetation to native or drought tolerant
 vegetation, and limiting irrigation. This approach also supports and encourages protection and
 restoration of natural areas where development occurs on parcels adjacent to Environmentally
 Sensitive Resource Areas.
- Minimizing Night Sky Impacts. Urbanization of Springwater will result in new lighting sources
 that could increase night sky illumination and impact the nocturnal environment. Applying site
 lighting restrictions reduces the development impact by avoiding off-site lighting and night sky
 pollution.
- Water Reuse. The high density of proposed industrial development, distance from the City's existing wastewater treatment plant, and potential demand for reclaimed water for either non-contact industrial uses or environmental benefits (such as aquifer recharge, stream flow augmentation, etc.) support investigating wastewater reuse in Springwater.

4.6.3 Summary of Proposed Plan Element

The City is encouraging sustainability in Springwater in three ways: regulation, recruitment, and incentives.

Regulation

Several green building techniques are incorporated into the Springwater Land Use Code in order to promote sustainability. The code requires all mixed-use, industrial, and office building to earn three points toward meeting Green Building standards by applying two or more of the practices identified in the development code. These practices include:

- Alternative transportation measures (bicycle storage, alternative fuel vehicle parking or refueling stations)
- Vegetated roofs (Eco-roofs)
- Wastewater reuse
- Water conservation
- Renewable energy
- Building recycling and use of recycled materials for construction
- Improving the building working environment (prohibiting smoking, providing operable windows, improving daylighting)

The code also requires developers to comply with low impact stormwater development practices, minimize impervious surfaces, reduce night lighting, and use xeriscape landscaping principles.

While the Springwater code does not require buildings to be certified by the U.S. Green Building Council's LEED program, it does provide a straightforward starting point if a developer elects to apply for certification.

Recruitment

Springwater's marketing and recruitment plan suggests several methods for positioning Springwater as a sustainable community. One of the suggestions is to incorporate elements of green building techniques in the development code, which has been addressed as described above. Other options include:

- Targeting "green" companies that produce environmentally friendly or holistic products
- Considering forming an eco-industrial park (EIP). This concept entails identifying manufacturing
 and service companies that benefit from co-location and collaboration in the management of
 resources and environmental concerns such as energy, water, and materials management.

Incentives

A group of Portland State University graduate students is working with the City to identify incentives for sustainable practices within Springwater. Incentives might include funding from outside sources (such as State or federal programs), tax credits, fee reductions and other City programs.

The City is also exploring the option of certifying Springwater as a LEED Neighborhood Development. This is a program under development by the U.S. Green Building Council. It is similar to the LEED certification for individual buildings, but looks at the neighborhood as a whole.

4.7 Public Facilities

4.7.1 Background

The Metro Council brought Springwater into the UGB in December 2002. When land is brought into the UGB, Metro UGMFP Title 11 requires that the added territory be brought into a City's Comprehensive Plan prior to urbanization with the intent to promote the integration of the new land into existing communities.

Title 11 requires conceptual public facilities plans for each of these services that demonstrate how Springwater can be served. The conceptual plans are to include preliminary cost estimates and funding strategies, including likely financing approaches and maps that show general locations of the public facilities.

To address this need, conceptual public facility plans were developed for water, wastewater, stormwater, and parks during the Concept Plan phase of the project. The general steps in generating the conceptual public facilities plans were:

- Inventory of existing system
- Needs analysis based on planned future uses
- Developing a conceptual system layout for each planning scenario, including facility needs and cost estimates
- Evaluating each conceptual public facility system with respect to project evaluation criteria
- Creating a preferred public facility alternative based on the preferred land use, transportation, and natural resource concepts and the scenario evaluation results.
- Refining facility needs, cost estimates, and funding strategies for the recommended plan.

The Concept Plan also included the CWG's adoption of plan goals. No specific goals were developed for water, wastewater, stormwater, or parks public facilities. However, evaluation measures associated with these public infrastructure areas were incorporated into evaluation measures for the broader community goals (i.e., create a community, livability, sustainability, etc.).

The Concept Plan and concurrent master utility plan work was the basis for the Public Facilities Plans that are included in this document. These Public Facilities Plans describe the elements necessary to comply with Statewide Planning Goal 11 and OAR 660-011-000 necessary to amend the City's Public Facility Plan for each of the public facilities:

660-011-0010

The public facility plan shall contain the following items:

- An inventory and general assessment of the condition of all the significant public facility systems which support the land uses designated in the acknowledged comprehensive plan
- A list of the significant public facility projects that are to support the land uses designated in the acknowledged comprehensive plan. Public facility project descriptions or specifications of these projects as necessary
- Rough cost estimates of each public facility project
- A map or written description of each public facility project's general location or service area
- Policy statement(s) or urban growth management agreement identifying the provider of each public facility system. If there is more than one provider with the authority to provide the system within the area covered by the public facility plan, then the provider of each project shall be designated
- An estimate of when each facility project will be needed; and
- A discussion of the provider's existing funding mechanisms and the ability of these and possible new mechanisms to fund the development of each public facility project or system

4.7.2 Summary of Major Issues

Current residents of Springwater have no public water, wastewater or stormwater systems. Water is currently accessed via underground wells and wastewater is primarily treated in private subsurface disposal systems. Stormwater runoff is conveyed to natural drainage areas or to drainage ditches adjacent to local roads.

Urbanization of Springwater requires that a public infrastructure system be constructed and maintained. Therefore, new water services, wastewater services, and stormwater management services will be required for Springwater. Urban service needs were evaluated for the entire Springwater area, although service provider responsibility for the portion of Springwater in Clackamas County has not yet been determined.

The major issues associated with the water and wastewater network revolved around providing connections to the existing City systems that maximize the use of available capacity without providing undue strain on the existing system. The City is currently taking measures to maximize the amount of wastewater conveyed by gravity and eliminate pump stations wherever possible, so wastewater system alternatives were designed to minimize or eliminate the need for future pump stations.

The stormwater system was designed around low impact development practices to be consistent with the desire to make Springwater a sustainable community, minimize public infrastructure needs, and be consistent with the stormwater management approach adopted for Pleasant Valley.

4.7.3 Summary of Proposed Plan Element

4.7.3.1 Water System

Recommendations for the water system in Springwater include a distribution network to serve the Springwater community, and improvements to existing infrastructure in the City to provide additional flow to Springwater from the City's current sources. To maintain consistency with the City's current practices, parallel piping is included in some areas to minimize the use of pressure reducing valves where possible. Improvements are summarized below.

- The Springwater system is divided into three service levels extensions of the South Hills, Intermediate, and Lusted service levels. Within each service level there is a network of distribution mains ranging in size from 12-inch to 18-inch. These mains are looped to the maximum extent possible.
- Existing 8-inch and 12-inch mains in two areas will need to be upsized to accommodate the demands anticipated in Springwater.
- Two new pumps will need to be added to Regner Pump Station. These pumps are to be of similar capacity to those existing at the pump station (1,100 gpm capacity).
- Two new reservoirs will be required. One will be located near and of a similar size as the existing South Hills Reservoir (2.6 MG) and the other will be located near and of the same size

as the existing Wheeler Reservoir (3.2 MG). Controls at the Regner, Barnes, and Salquist Pump Stations will have to be modified to incorporate these new tanks.

No provisions are included in the recommended plan to serve the Phase 2 Springwater area. It is possible that service will be provided by the Sunrise Water Authority, but no formal agreements regarding potable water service have been reached.

The estimated cost of the water system is \$23.2 million. These improvements will be funded through system development charges (SDCs). SDCs adopted for Springwater should be sufficient to fund required improvements over the life of the development; however depending on the location of the early developments, initial investment by Gresham may be required. This investment will be minimized if the initial development is within a single service area, and is located in relatively close proximity to an existing storage tank.

4.7.3.2 Wastewater System

The recommended wastewater system for Springwater includes a gravity collection system to serve the Springwater community, and improvements to existing infrastructure in the City to convey the additional flow from Springwater to the City's treatment plant. Improvements are summarized below.

- The backbone of the Springwater collection system is the extension of the Johnson Creek interceptor along Telford Road. The interceptor will extend from the terminus of the existing system at 252nd Avenue/Telford Road to approximately Stone Road/Telford Road. The interceptor size will range in diameter from 12 inches at Stone Road to 21 inches at the connection to the existing system.
- A series of 8-inch to 18-inch gravity sewers will convey wastewater from the development areas
 to the interceptor extension. These new sewers will be routed in existing or proposed
 roadways.
- Two new 8-inch collectors are required to facilitate proposed development on the Brickworks site.
- Several new sewers will discharge directly to the existing Johnson Creek interceptor. These
 include the collectors from the Village Center area, the residential neighborhood north of the
 Village Center.
- A portion of the existing Johnson Creek Interceptor pipeline will require upsizing (approximately 2,100 feet of 15-inch diameter pipe will be replaced with 21-inch diameter pipe) between Hogan Road and the Linneman Pump (lift) Station near SW Pleasant View Drive (190th Street).
- The Linneman Pump (lift) Station is currently capacity limited and will be replaced by a larger pump station (and force main) or a gravity pipeline to convey the Johnson Creek Interceptor flows to the City's treatment plant.
- Preliminary infrastructure improvements to serve Springwater Phase 2 (southwest of the current planning area) were developed. These improvements are based on the assumption that

all of the area that drains by gravity to Springwater will be served by the City of Gresham. The topography in the Phase 2 area results in gravity wastewater flow being conveyed along Sunshine Creek. It is anticipated that flow from the Phase 2 area would enter the Springwater system at approximately the intersection of 252nd Avenue and Rugg Road. In order for the City to provide service to this area, the main interceptor through Springwater would need to be upsized, and a new interceptor provided to route this flow from approximately the intersection of 252nd Avenue and Telford Road to the treatment plant. An alignment study for this new interceptor would need to be provided in the future to determine the optimal routing of such an interceptor.

The estimated cost of the wastewater conveyance system to provide service for Springwater is \$26.7 million. This cost does not include the reimbursement (or future investment required) for wastewater treatment plant capacity.

While the system was developed based around conventional conveyance and treatment of wastewater, there may be opportunities to investigate alternative treatment and reuse in Springwater. Satellite wastewater treatment is becoming more cost-effective for onsite treatment of sanitary wastewater from large industrial sites. There could be multiple benefits of satellite treatment in Springwater, including:

- Providing irrigation water for public parks or other public areas (schools, government facilities, etc.)
- Providing flow augmentation in Johnson Creek
- Providing irrigation water for nursery or agricultural land outside of the study area in exchange for water rights

In addition to these benefits, satellite treatment and effluent reuse is consistent with the desire to make Springwater a green development. Use of satellite or onsite treatment could even be incorporated in a public demonstration project in a highly visible area such as the Village Center to educate the public and further promote sustainable development in the community. The opportunities associated with reuse are strongly dependent on the specific types of industries that locate in Springwater. The City should continue to evaluate opportunities for satellite treatment and effluent reuse as development occurs, and should conduct early discussions with the Oregon DEQ to determine requirements associated with this type of system.

4.7.3.3 Stormwater System

Historical drainage practices in Springwater have resulted in a significantly altered watershed and have had a dramatic adverse impact on watershed health, especially in riparian areas. The recommended stormwater system for Springwater is intended to minimize the impact of development and maintain or restore watershed functionality.

As in Pleasant Valley, stormwater management in Springwater is based on green practices that include both onsite stormwater management and public infrastructure facilities. Both components use

techniques and processes that mimic natural hydrology to the greatest extent practical, reducing impacts of runoff to pre-development conditions, or improving over current conditions.

Rather than routing runoff to underground pipes for conveyance, runoff will be conveyed through green street swales and swale culverts. Vegetated swales located between the roadway and sidewalks will slow the flow of runoff and also provide some infiltration, reducing the quantity of stormwater that must be managed in regional facilities. These swales will generally have an 8-foot top width, 2-foot bottom width, and 4:1 side slope. In areas where the standard swale geometry does not provide adequate capacity, a 10-foot top width will be provided. Approximately four miles of swale improvements are recommended. In addition, 21 stream crossings have been identified. These crossings, which will be a combination of reinforced concrete box culverts, circular culverts, and bridges, will be constructed in conjunction with roadway improvements and will be designed to provide fish passage.

Regional facilities will control the flow of runoff back to the streams in order to regulate the rate and volume of flow entering the stream. In addition, vegetation in the facility will improve water quality by "polishing" the runoff to remove excessive sediment and pollutants⁵. Fifteen new regional stormwater facilities have been identified for the Springwater planning area. This includes two facilities in the Brickyard area in the existing city limits, one facility at the base of the Persimmon Country Club, and 13 facilities within the area added as part of the 2002 Urban Growth Boundary expansion. All of the proposed facilities are located in Multnomah County. The facilities range in size from 4 acre-feet to 22 acre-feet, providing volume for flood control, channel stability enhancement, and water quality enhancement. Flow that does not enter a regional facility will be treated in local facilities. The total cost of recommended stormwater improvements in Springwater is \$22.6 million.

In conjunction with recommended capital improvements for stormwater management, onsite stormwater management in Springwater will require the use of green development practices. Green development practices are a set of techniques that mimic and incorporate the predevelopment hydrology of a site into future development. Green development practices include site management techniques that minimize (1) disturbance to existing soils, tree canopy, and other sensitive natural resource features and (2) impervious surfaces, to reduce the production of surface runoff. They also manage runoff through techniques that use natural areas and landscaping to treat, retain, attenuate, and infiltrate stormwater within each development site instead of using traditional piped collection and conveyance systems.

⁵ Pleasant Valley Implementation Plan Report, December 2003.

4.8 Parks, Trails, and Open Space

4.8.1 Background

There are currently no parks in Springwater. There is one trail – the Springwater Trail – that bisects the planning area. Both regional and site conditions directly affect the potential of parks, open space, and trails in Springwater. These regional and site conditions include the following:

- Regional Trails outlined in Metro's Trails Master Plan, including the Springwater Trail that runs
 through Springwater, the 40 Mile Loop Trail planned to be located less than a mile to the
 northeast of Springwater along Beaver Creek, and the proposed East Buttes Loop Trail that will
 be located directly to the west of Springwater.
- Natural Features including the local buttes (Hogan Butte in the northwest portion of Springwater, and additional buttes directly south of Springwater), Johnson Creek and its tributaries running throughout the study area, and significant forested areas along creek corridors and in upland areas.
- Nearby parks and open spaces including the Gradin Youth Sports Park, Southeast Neighborhood Park, the privately owned Persimmon Golf Course, and public open space adjacent to the Springwater Trail.

The City provides a number of park and recreational amenities for the community. These are categorized as follows:

- Neighborhood Parks provide access to basic recreation opportunities for nearby residents of all ages. They are located within walking and biking distance of all users, and may include urban plazas in denser areas to provide space for community events.
- Community Parks are generally located adjacent to natural resources and/or in areas with good vehicular access. They accommodate larger group activities, provide a variety of accessible recreation opportunities for all age groups, offer environmental education opportunities, serve recreational needs of families, and create opportunities for community social activities.
- *Open Space, greenways, and corridors* protect natural and scenic resources, and create nature-oriented outdoor recreation and trail-oriented activities.

4.8.2 Summary of Major Issues

The City currently has Level of Service standards for determining the acreage of particular park types required to meet the needs of a community. Historically, parks have been developed largely to serve the needs of residential communities. Therefore, using the City's current Level of Service standards would not provide amenities to support the anticipated 17,000 employees working in Springwater. To address this need, a Level of Service standard for employees was added to the typical residential Level of Service standards for community park areas. Similarly, an employee contribution was included in the Level of Service calculation for open space needs, with the intent of providing appropriate

opportunities for employees to recreate in Springwater. The Level of Service was based on the City of Portland's practice of calculating parks levels of service including each employee as 0.32 residential equivalents. Subsequent to completion of the Parks Master Plan for Springwater, it was determined through a separate study that the City of Gresham's current ratio is 0.10 employees per resident.

Determining trail locations also reflected the unique nature of Springwater. The purpose of trails is to interconnect parks and open spaces; to maximize access to programs and facilities; to promote physical fitness and health for a variety of users; to encourage social interaction and community pride; to provide opportunities for rest and relaxation within natural settings through trail related recreation; to reduce auto-dependency and enhance connections to transit facilities; to link open space amenities with homes, workplaces and other community facilities; and to provide outdoor classroom opportunities for environmental education. Balancing these various purposes in Springwater resulted in the identification of two distinctly different trail facilities.

4.8.3 Summary of Proposed Plan Element

The proposed parks and open space plan for Springwater incorporates the following elements:

Neighborhood Park

Recommended neighborhood parks include a Village Center park and park blocks. The park blocks are proposed along the north-south and east-west axes of the Village Center, and provide pedestrian access to the Village Center through the heart of the commercial and mixed-use development. At the intersection of these park blocks is a Village Center Park and Plaza that will serve as the primary public park for the area. The Village Center Park is envisioned to include a multi-use plaza with seating, public art, pedestrian walks, permanent restrooms, children's play equipment, and room for non-organized sports such as bocce ball. The Village Center Park could also be used for sustainable demonstration projects such as small-scale stormwater management or wastewater treatment and reuse facilities.

Community Parks

The Plan recommends creating two new community parks, located adjacent to natural resources and/or in areas with good vehicular accessibility.

The nature-oriented Springwater Community Park is envisioned to be located along the Johnson Creek Corridor and adjacent to the residential districts. It will provide two youth sports fields, and a regionally significant natural park area, providing interpretive educational opportunities. This park is intended to tie together open space, trails, and interpretive opportunities into a respectful and educational encounter with the natural environment. By locating the park along the Johnson Creek and Springwater Trail corridor, visitors would be able to enjoy the natural features of the district and become informed of the challenges facing the overall watershed. It is envisioned that this park would become the identity of the district. The larger district goals of sustainability should be expressed in the design and implementation of the park.

The athletic facility-oriented East Springwater Park will be located east of US. 26, and will provide two to three adult sports fields for employee recreational opportunities as well as for the adjacent

neighborhood to the north. This park is intended to be a community-wide resource with organized sports fields for adults and youth, and therefore be accessible by pedestrians, bikes and cars.

Trails

The recommended trails plan for Springwater creates two loop trails to provide resident and employee access within the area, and also creates connections to existing and planned trails adjacent to Springwater. The precise alignment of the Employee Loop Trail will need to be further considered during implementation of the Springwater Plan.

The Employee Loop Trail alignment options (roadside and streamside) are under continuing investigation. The following considerations will be weighed in selection of the final location of the Employee Loop Trail:

- Maintenance: The selection of the roadside vs. streamside alignment option has potential implications for on-going maintenance responsibilities and practices. The roadside option could result in shared maintenance responsibilities between parks and transportation divisions within the City, while the streamside option and its more complex natural area maintenance requirements requires specialized expertise that could be developed in the Parks and Recreation Division. The approach to maintenance practices in the roadside option are pathway litter patrol and conventional landscape maintenance. The streamside option would require litter patrol and a carefully-considered vegetation management plan for habitat preservation and enhancement goals.
- **Trail R.O.W. Acquisition:** The evaluation of the acquisition costs for trail ROW alignment options is on-going. The roadside trail has the advantage of being incorporated in the Street ROW acquisition effort, while the streamside option would require a separate negotiation.
- Implementation Cost: Trails along creeks are potentially more costly to implement because of environmental restrictions and access limitations.
- **Connectivity:** Both the roadside and streamside trail alignment options offer similar connections to surrounding neighborhoods and the broader Gresham community. The primary difference in this evaluation is that the streamside option greatly enhances trail users connections to the natural environment over the roadside alignment.

Open Space/Greenways

The Plan recommends purchasing between 120 and 150 acres of Parks-funded open space and greenways to make available as a public amenity for residents and employees of Springwater. This allocation will be prioritized first for the acquisition of property along the Johnson Creek and Springwater Trail corridor, and along the McNutt and Brigman Creek corridors for the Village Center Loop Trail. Additional open space acquisition should be used for the acquisition of natural resource areas, based on the strategy identified in the Natural Resources Report.

4.9 Brickworks Heavy Industrial Site

4.9.1 Background

The Brickworks Heavy Industrial Site of approximately 159 acres is within the existing City of Gresham and has been designated as a Heavy Industrial land use district since 1980. It has had only minimal industrial development and has seen the construction of two schools on the overall site, approved under prior City land use standards. The most substantial industrial use on the overall site is a longtime Brickworks facility and a Concrete Pavers facility now under construction and owned by Mutual Materials, Inc. This industrial use encompasses only a small part of the overall site, most of which is vacant at this time.

When the 2002 Urban Growth Boundary expansion brought in the large Springwater area, the City agreed to analyze the Brickworks site as part of the overall Springwater planning and to develop recommended appropriate land use districts. The Brickworks site was included in all of the goal development, documentation, data analysis, public involvement, natural resources, public facilities master plans, economic reports, and related efforts as part of the Springwater Plan. The Brickworks site was brought into the Springwater Plan boundary and the Springwater land use designations were applied to the Phase I Brickworks site subsequent to the adoption of the Springwater Plan for the UGB expansion area.

4.9.2 Summary of Major Issues

Industrial Development and Site Suitability

The Brickworks site was analyzed together with the balance of the Springwater Plan Area, taking into account all of the regional employment trends, Metro forecasts, and the projection for East Multnomah County's emergence as an increasingly important jobs center. The Brickworks site had many of the same advantages and disadvantages for industrial growth as much of the rest of the Springwater Plan area.

The area is relatively flat, but is not very well served by a transportation network which would support intensive industrial development. There are some relatively minor natural resource areas in the northwest portion of the site, and a considerably larger natural resource area being a mature tree grove in the southeast portion of the site. There is abutting existing residential development to the east and the north, in addition to the two existing schools and a small maintenance facility in the northeast portion of the site. The area immediately to the north (across SE Palmquist Road) is the site of a slowly developing public sports park complex of several athletic fields.

Generally, considerable analysis and documentation exists to demonstrate that this is not a viable Heavy Industrial site. Given the lack of available Industrial and employment sites in the Metro area, and given the other elements of the Springwater Plan for those areas to the south and southeast of the Brickworks site, portions of the site identified were as having good potential for future Industrial and/or jobs growth. A significant majority of the overall acreage was identified as viable jobs land.

Other areas of the site, particularly those near the schools and the Sports Park were identified as being most appropriate for residential development.

For Phase I, the Plan designates approximately 27.2 acres in the north and central portions as "Research Technology Industrial-Springwater" (RTI-SW). This area would be compatible as Metro 2040 Industrial Land

Natural Resources

A Natural Resources inventory and ESEE analysis for the overall Brickworks Site was completed as part of the Springwater Plan. In Phase I the resulting areas for protection include two relatively small (approximately 7.1 acres total) stream segments in the northwest portion of the site. The stream segments feed into Johnson Creek at offsite locations.

Consistent with the Springwater Plan, a land use designation of "Environmentally Sensitive Resource Area – Springwater" (ESRA-SW) was applied to this identified resource area.

The Natural Resource Overlay replaced the ESRA and covered substantially the same area.

Residential Lands

Consistent with the balance of the Springwater Plan area, analysis was done on the suitability of portions of the site for residential development. Significant components of that analysis were a review of the existing abutting residential development to the east and to the northwest, the location of the two relatively new schools in the northeast area of the site, the types and numbers of residential housing in the immediate area, and the needs for new residential housing to support the potential jobs being created both within the Brickworks site and in the new Springwater Industrial and Employments lands to the south and southeast.

The small portion (about 7 acres) of the School ownership property which is vacant and available for development is in the central east portion of the larger Brickworks site. As such it is not well suited to Industrial or Employment uses. It is functionally and physically most well connected to the existing single-family detached subdivisions to the east. The public facilities and street network make this small area a logical extension of that neighborhood. Additionally the abutting developed schools and the future Sports Park to the north make this a logical site for future subdivision development compatible with the existing abutting uses.

The existing schools were permitted under prior City of Gresham code provisions which allowed public schools within Industrially designated lands. That is no longer the case. As such, it is the current City policy to generally encourage schools to be located within Residentially designated lands.

This plan designates the school sites and the vacant school owned properties (a total of approximately 24 acres) as "Low Density Residential-Springwater" (LDR-SW).

The analysis showed that there is some lack of ownership townhome options within this particular area. Taking into account the potential jobs in the area, the Sports Park, and the schools, this plan designates approximately 19 acres as "Townhouse Residential-Springwater" (THR-SW). The Metro

2040 designation for the residential lands is "inner neighborhood." All of the proposed residential lands in the Brickworks Site are in Phase I.

Summary of Proposed Plan Elements

Consistent with the adopted Springwater Plan for the new UGB Expansion area, the Brickworks Site Plan addition to the overall Springwater Plan District, as well as the mix and the acreages for the subdistricts provide for a mix of uses, heavily weighted to the Industrial and Employment needs of the City and the Region, preserving an acreage of Natural Resource lands, and providing the opportunity for a range of housing and support commercial services that make the Brickworks site a viable development area.

Section 4.9 Supplementary Tables:

Table 1: Brickworks Site Buildable Land Analysis - Gross Acres by Classification

3.6
3.6
9.1
7.2
1.6
58.6
_

Table 2*: Brickworks Site - Buildable Land Analysis - Gross to Net Assumption

Plan Sub-District	Description	Gross Buildable Acres	Gross to Net Calculation ¹	Net Buildable Acres
LDR-SW	Low Density Residential	9.12	22%	7.1
THR-SW	Townhouse Residential	19.1	22%	14.9
RTI-SW	Research-Technology Industrial	27.2	22%	21.2
Total Acres		52.2		43.2

¹ Gross-to-Net of 22% is based on the 25% standard presented by Metro in the 2002-2022 Urban Growth Report: A Residential Land Need Analysis Final Report – December 2002 Page 20 Appendix A, Item #3, Ordinance 02-969. The 3% discount represents land deducted in Table 1 to account for parks.

² The land improved with the school improvements is not included in the gross acres.

^{*}Tables 2, 3 and 4 do not include data or calculations regarding Phase II.

Table 3*: Brickworks Site Buildable Land Analysis - Density Assumptions

Plan Sub- District	Net Buildable Acres	Assumed Residential Lot Size	Assumed Square Feet Per Unit	Assumed Floor Area Ratio	Dwelling Units	Employment Land Building Square Feet ¹	Square Feet Per Employee ²	Jobs
LDR-SW	7.1	6,000		N/A	51			
THR-SW	14.9	2,500		N/A	259			
RTI-SW	21.2	0		.55		507,910	350	1,451
Total	43.7				310			1,451

¹Based on the average Floor Area Ratios (FARs) for the RTI-SW district found in the Springwater Title 11 Compliance Report

Table 4*: Brickworks Site Buildable Lands Analysis – Summary of Development Capacity

New Dwelling Capacity	Net DU Per Residential Acre	Net Residential Land Acres	Dwelling Units
LDR-SW	7.2	7.1	51
THR-SW	17.4	14.9	259
Total New Units			310
New Net Residential Land Acres		22.0	
Dwelling Units per Net Residential Buildable Acre			14.0
New Job Capacity			
RTI-SW			1,451
Total Job Capacity			1,451

Tables 2, 3 and 4 do not include data or calculations regarding Phase II

(Section 4.9 added by Ordinance 1634 effective 1/18/07)

Urban Growth Management Functional Plan (UGMFP)

Title 11 Compliance Report

Introduction

This report describes how the Springwater Plan District (Plan) complies with Title 11 of the Metro Urban Growth Management Functional Plan (UGMFP).

² From the Springwater Title Compliance Report

^{*}Tables 2, 3 and 4 do not include data or calculations regarding Phase II.

In December 2002, the Metro Council (Ordinance No. 02-969B) brought the Springwater Community Plan area into the Urban Growth Boundary (UGB). Land brought into the UGB is subject to <u>Title 11:</u> <u>Planning for New Urban Areas</u>.

It is the purpose of Title 11 to require and guide planning for conversion from rural to urban use of areas brought into the UGB. It is the intent of Title 11 that development of areas brought into the UGB implement the Regional Framework Plan and 2040 Growth Concept. (3.07.1105 – Purpose and Intent)

All territory added to the Urban Growth Boundary ... shall be subject to adopted comprehensive plan provisions consistent with the requirements of all applicable titles of the Metro Urban Growth Management Functional Plan and, particularly, this Title 11. The comprehensive plan provisions shall be fully coordinated with all other applicable plans. The comprehensive plan provisions shall contain an urban growth plan diagram and policies that demonstrate compliance with the RUGGOs, including the Metro Council adopted 2040 Growth Concept design types. (3.07.1120 – Plan Requirements)

For purposes of this report only, the Springwater Community Plan area is the 1,151.3 acres in Multnomah County brought into the UGB in 2002 (Metro Study Area 6 and part of Study Area 12). There are three areas included in the Springwater Community Plan study area that are not subject to this report (See Figure 1). The area shown in Figure 1 as 2020 Springwater UGB Expansion Area is the area subject to this report.

- Study area 12 of the 2002 UGB expansion included 139 acres on land in Clackamas County (the area east of 252nd Avenue) that originally was being considered as part of the Springwater Community and was included in the study area for analysis purposes. The land was included in the City of Damascus 2004 incorporation and thus is not subject to this Title 11 Compliance Report.
- Unincorporated land (119 acres) found at the northwest corner of the Springwater Community that has been inside the UGB (and the Gresham's Urban Services Boundary) for over 20 years.
- The "Brickworks" site which is 183 acres of designated Heavy Industrial land within the
 Gresham city limits. It was included in the study area to analyze how the site would work with
 the UGB expansion area and the appropriateness of re-designating the site or portions of the
 site as employment or for mixed-uses.

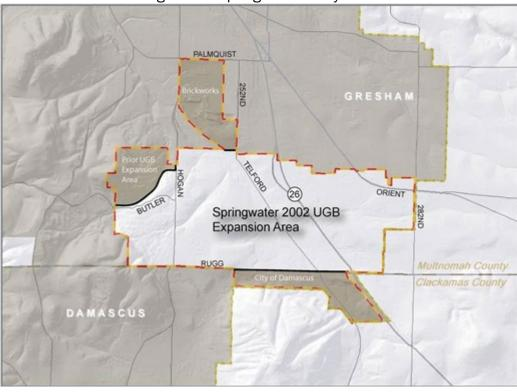


Figure 1 - Springwater Study Area

Title 11 requires the submittal to Metro of the following:

On or before 60 days prior to the adoption of any comprehensive plan amendment subject to this Title 11, the local government shall transmit to Metro the following:

- 1. A copy of the comprehensive plan amendment proposed for adoption;
- **2.** An evaluation of the comprehensive plan amendment for compliance with the Functional Plan and 2040 Growth Concept design types requirements and any additional conditions of approval of the urban growth boundary amendment. This evaluation shall include an explanation of how the plan implements the 2040 Growth Concept;
- **3.** Copies of all applicable comprehensive plan provisions and implementing ordinances as proposed to be amended. (3.07.1130.A Implementation Requirements)

The City submitted the Planning Commission Draft to Metro on July 29, 2005, and which constitutes a copy of the proposed comprehensive plan amendments and applicable plan provisions and implementing ordinance to be amended. The Springwater Community Plan (CPA 04-8178) consists of the following:

- Springwater Community Plan Summary
- Springwater Natural Resources and ESEE Analysis Report
- Springwater Economic Development Strategy Report

- Springwater Title 11 Compliance Report
- Springwater Goals, Policies and Action Measures
- Springwater Public Facility Plans (water, wastewater, stormwater, parks)
- Springwater Plan District Plan Map
- Springwater Plan District Land Use Development Code
- Springwater Transportation System Plan

This report constitutes the compliance evaluation report. The City has scheduled, at the earliest, an October 4 enactment meeting, so that the 60 days prior provision is met. The City, on May 13, 2005, submitted to Metro an earlier draft of the proposed Comprehensive Plan Amendments, which was at least 45 days prior to the first scheduled hearing (Planning Commission on August 8, 2005).

Section 3.07.1130.B provides a method of extending timelines for adoption of comprehensive plan amendments required by Title 11. No extension of timelines is requested.

Organization

The rest of this report is organized to first show the text of a Title 11 criterion or other applicable provisions or the Conditions of Approval for Ordinance 02-969B (italicized); and second provide findings that describe how the proposed comprehensive plan amendments (CPA 04-8178) comply with the specific criterion; and third reach a conclusion as to whether or not the criterion is met.

Section 3.07.1120 Urban Growth Boundary Amendment Urban Reserve Plan Requirements

A – Provision for annexation to a city or any necessary service districts prior to urbanization of the territory or incorporation of a city or necessary service districts to provide all required urban services.

Findings

The Plan lands are currently in unincorporated Multnomah County. The City has an Intergovernmental Agreement (IGA) with Multnomah County (Transition of Planning and Development Services) that provides that the City will be responsible for urban reserve planning (Fourth Amendment 3/11/98). This amendment is to a 1979 Urban Planning Area Agreement that provides for Gresham providing urban services after annexations.

Gresham and Multnomah County also have an IGA specific to Springwater (5/13/04). This IGA established a Gresham and Multnomah County partnership that includes doing the following:

- Create a Springwater Urbanization Plan consistent with Title 11
- Coordinate with Metro, ODOT, Clackamas County, TriMet and the Damascus/Boring Concept Planning project
- Utilize a comprehensive public involvement process

- Address mutual objectives of a jointly adopted resolution which includes addressing the urban/rural edge
- Pursue mutual efforts to develop and implement the financial components necessary to implement the Plan.
- Pursue mutual efforts to amend the Regional Transportation Plan (as needed) and to support funding projects through MTIP and other funding sources

The City provides full city services including water, wastewater, stormwater, fire, police, development and building services, parks and trails, and streets. The City has a current IGA with Multnomah County (1995) regarding arterial and collector road jurisdiction. The Springwater IGA provides that the 1995 roads IGA would continue to be implemented but also recognized that the City and the County may enter into good faith discussions and negotiations on road jurisdictions.

The City has an established Urban Services Boundary (USB). The USB establishes the geographical limits of where the City provides, or will provide after annexation, city-supplied urban services. A recent ordinance (CPA 04-1480) amending the USB to include the lands covered by the Title 11 compliance report was passed by the Council and became effective on June 3, 2005. This ordinance also established a new annexation goal to "provide for the orderly and efficient annexation of Pleasant Valley, Springwater and subsequently planned new community urban areas." This ordinance also updated the City's annexation approval code to be consistent with the Metro 3.09, including allowing for the expedited annexation process. Criterion includes "For Springwater, the adopted Springwater Plan District Plan Map shall apply" and adopted Public Facility and Transportation System Plans shall apply. As is discussed elsewhere in this report the Plan includes public facility and transportation system plans.

Conclusion

The City is engaged in the urban reserve planning for Springwater and will provide city-supplied urban services to Springwater after annexations as provided for in agreements with Multnomah County. As the City is a full service city no additional agreements with other urban service providers are necessary. The City has included Springwater in its USB and has annexation code provisions that can allow for annexations after the comprehensive plan amendments are adopted and effective. The Plan is consistent with this criterion.

B – Provision for average residential densities of at least 10 dwelling units per net developable residential acre or lower densities that conform to the 2040 Growth Concept Plan design type designation for the area.

Findings

The Metro Order that brought Springwater into the UGB only anticipated residential acreage west of Hogan Road (Inner Neighborhood) and potentially along Hogan Road (Corridor). The Plan does provide for residential acres west of and along Hogan Road but it also provides for some residential acreage east of Hogan Road. Findings and conclusion regarding 2040 Growth Concept Plan design types are

found in response to Condition B of General Conditions Applicable to All Land Added to UGB found later in this report.

The 2002 UGB expansion added just less than 1,300 acres of land. 1,151 acres of the expansion is within the portion of Multnomah County to be governed by the City, and is such the subject of this title 11 compliance. The table below details the amount and distribution of land within the Plan both within the 2002 UGB expansion and the area that was in the UGB prior to the 2002 expansion.

Table 1: Springwater Buildable Land Analysis – Gross Acres by Classification

Plan Sub-District	Plan Data Estimate Prior UGB Expansion Area	Plan Data Estimate 2002 UGB Expansion	Plan Data Estimate Total
ESRA	66.2	304.8	371.0
Parks		33.6	33.6
VLDR-SW	54.0	43.1	97.1
VLDR-SW (Private Open Space) ¹		105.1	105.1
LDR-SW		99.4	99.4
THR-SW		43.5	43.5
NC-SW		7.4	7.4
VC-SW		23.3	23.3
RTI-SW		106.8	106.8
IND-SW		384.2	384.2
Total Acres	120.1	1,151.3	1,271.5

¹ Comprised entirely of Persimmon Golf Course lands – not expected for development

Of the 1,151.3 acres of land within the lands subject to Title 11, protected environmental lands, and land set asides for infrastructure and parks (Gross to net reduction), 552 acres were determined to qualify as "Net Buildable". Table 2, below, describes the allocation of these lands

Table 2: Springwater Buildable Land Analysis - Gross to Net Assumption

Plan Sub-District	Description	Gross Buildable Acres	Gross to Net Calculation ²	Net Buildable Acres
VLDR-SW (Prior UGB Expansion Area)	Very Low Density Residential	54.1	22%	42.2
VLDR-SW (2002 UGB Expansion Area)	Very Low Density Residential	43.1	22%	33.6
LDR-SW	Low Density Residential	99.4	22%	77.5
THR-SW	Townhouse Residential	43.5	22%	33.9
NC-SW	Neighborhood Commercial	7.4	22%	5.8
VC-SW	Village Commercial (mixed use)	23.3	22%	18.2
RTI-SW	Industrial	106.8	22%	83.3
IND-SW	RSIA Industrial	384.2	22%	299.7
Total Acres		761.9		594.3

² Gross-To-Net of 22% is based on the 25% standard presented by Metro in the 2002-2022 Urban Growth Report: A Residential Land Need Analysis Final Report - December 2002 Page 20 Appendix A, Item #3, Ordinance 02-969. The 3% discount represents land deducted in Table 1 to account for parks.

With the proposed comprehensive plan and implementing ordinances the area will have a capacity for 1,456 total dwellings at buildout occupying 145.1 net acres of buildable residential land. Accordingly Springwater achieves the Metro standard of an overall average density equal to or greater than 10 dwelling units per net residential acre of land with an average of 10.04 Units per Net Residential Buildable Acre (NRBA).

Table 3, below summarizes the residential density assumptions for the Springwater Plan District:

Table 3: Springwater Buildable Lands Analysis – Summary of Residential Development Capacity 2002 UGB Expansion Area

New Dwelling Capacity	Net DU Per Residential Acre	Net Residential Land Acres	Dwelling Units
VLDR-SW	3.63	33.62	122
LDR-SW	7.26	77.55	563
THR-SW	17.42	33.93	591
VC-SW		NA = MU Land ⁴	180
Total New Units			1,456
New Net Residential Lan	d Acres	145.1	
Dwelling Units per Net Ro	esidential Buildable Acre		10.04

⁴ The residential component of the mixed-use village will be stipulated in the master plan requirement for certainty of capacity.

Conclusion

The proposed comprehensive plan amendments are consistent with this criterion. The residential density, as stated above averages 10.04 units per net buildable residential acre of land.

C – Demonstrable measures that will provide a diversity of housing stock that will fulfill needed housing requirements as defined by ORS 197.303. Measures may include, but are not limited to, implementation of recommendations in Title 7 of the Urban Growth Management Functional Plan.

Findings

The City's approach to providing a diversity of housing in Springwater is closely tied to meeting housing needs related to the industrial and employment districts. Springwater was originally seen as only having housing on the west side of Hogan Road and perhaps along the Hogan Road corridor. Residential development on the west side of Hogan Road is limited by the existing golf course development, slopes and stream areas. A small lot (attached and detached) sub-district (THR-SW) is proposed along the corridor in the non-sloped and non-golf course areas and larger lot single family housing (VLDR-SW, LDR-SW) elsewhere. Some housing is proposed on the west side of Hogan Road. This will support the Village Center and provide some nearby housing for industrial and employment districts. These areas are not well suited for industrial development due mainly to topography and natural resources.

Five key housing types are proposed for Springwater (see Table 4 for Housing Range):

- 1. Large Lot Single Family Detached Housing (Average 12,000 square foot lots).
- 2. Standard Single Family Detached Housing (Average 6,000 square foot lots)
- 3. Small Lot Single Family Detached Housing
- 4. Townhouse Single Family Attached Housing
- 5. Attached housing in Mixed Use Buildings in the Village Center

Table 4 Springwater Buildable Lands Analysis - Housing Range

Plan Sub-District	Net Buildable Acres	Assumed Residential Lot Size	Dwelling Units
VLDR-SW (2002 UGB Expansion Area)	33.6	12,000	122
LDR-SW	77.5	6,000	563
THR-SW	33.9	2,500	591
VC-SW ¹	12.7	01	396
			1,672
			(216)
Total	157.7		1,456

¹ 1,000 square foot unit size applied for potential capacity for mixed-use housing development

Key issues related to housing choice addressed by the Springwater Plan District include:

- A focus on executive housing opportunities primarily on or near steeper slopes. Topography
 and streams along with the proximity to the Persimmons Golf Course provides an opportunity
 provide some housing opportunities for upper management and executives related to the
 Springwater industrial and employment areas.
- Locating small lot (attached and detached) housing along Hogan Avenue, a 2040 Corridor and planned primary transit route. This small lot housing is also located near the Village Center along two collector streets, one of which will provide local transit circulation service. The units provide additional housing to support the industrial and employment districts.
- Locating standard lot detached housing north and near the Village Center on those lands that
 are more constrained by slope and stream corridors than other areas in Springwater. And
 which will have limited access to US 26 as the planned future access is at the southern section
 of part of Springwater.
- Allowing and promoting housing over commercial (mixed-use buildings) in the Village Center to help create a lively pedestrian district.
- Planned and existing housing units, coupled with an anticipated 15,000 employees, are intended to provide necessary support for the Village Center. The Village Center has been identified as an important amenity for attracting industries to Springwater.

ORS 197.303 is a State planning statute that defines "needed housing." Needed housing in general is the housing types shown to be needed within an urban growth boundary. Additionally, it means, but is not limited to, attached and detached single-family housing and multiple family housing for both owner and renter occupancy, government assisted housing, manufactured dwellings parks, and manufactured dwelling on single lots within single-family dwelling subdivisions.

All of these "needed housing" types except for manufactured dwelling parks are proposed for Springwater. Government assisted housing is not a function of zoning or permitted uses. The City does allow special needs housing and elderly housing as community service uses in the Springwater residential districts.

Demonstrable measures that provide a diversity of housing include:

- Permitting the following housing types in the three proposed residential sub-districts. The
 proposed VLDR-SW and LDR-SW will allow single family and manufactured homes on individual
 lots. The LDR-SW will allow duplexes and both the VLDR-SW and LDR-SW will allow accessory
 dwellings. The THR-SW allows attached and detached single family on small lots and accessory
 dwellings in conjunction with the detached single family dwellings.
- Attached Housing is allowed in the mixed-use Village Center (VC-SW). Housing opportunities are focused on mixed-use buildings.

- Provisions for planned developments to allow an alternative of clustering of units in part to preserve open spaces.
- Provisions for elderly and special needs housing in all residential districts.

Conclusion

The Plan has demonstrable measures to provide diversity of needed housing in single family, townhouse and mixed-use sub-districts. The City is in compliance with Title 7 and measures utilized within the existing city boundaries will also be utilized in Springwater. The proposed comprehensive plan amendments are consistent with this criterion.

D – Demonstration of how residential developments will include, without public subsidy, housing affordable to households with incomes at or below area median incomes for home ownership and at or below 80% of area median incomes for rental as defined by U.S. Department of Housing and Development for the adjacent urban jurisdictions⁶. Public subsidies shall not be interpreted to mean the following: density bonuses, streamlined permitting processes, extensions to the time at which systems development charges and other fees are collected, and other exercises of the regulatory and zoning powers.

Findings

The Springwater Plan includes homeownership and rental housing opportunities for households at or below median household income. For households at or below \$37,107, the median household income for Gresham according to the estimate by the 2003 American Community Survey, the proposed mixed-use attached units in the Village Center and the detached and attached small lot units in the THR-SW sub-district are considered affordable.

According to HUD guidelines, housing is affordable if annual mortgage payments are no more than 26 percent of the household's annual income⁷. In Gresham, that would equate to \$804 per month. Fannie Mae contends that affordable housing should be dependent on the household's total debt, not just mortgage debt, and recommends a range of 35% to 41% of monthly gross income to determine the range of housing affordability. Both Fannie Mae and HUD consider the following assumptions to be standard lending practices when determining affordable home prices: 30 year mortgage, 6.75 annual interest rate, 90 percent financed. Based on these assumptions, the Fannie Mae mortgage calculator (http://www.fmcalcs.com/tools-tcc/fanniemae/calculator) was utilized to determine a range of affordable home prices. Homes selling between \$77,886 and \$133,521 are considered affordable for those at or below median household income. Table 5 below specifies the affordable home selling prices.

⁶ Statistics for analyzing affordable housing are based on current Gresham homeownership markets.

⁷ From the Witch Hazel Village Community Plan, June 30, 2003.

	Table 5.74101dable Homeownership 1 Hees							
% of Mortgage	Actual Dollars of	% of Other Debt	Actual Dollars of	Affordable	Home			
Debt	Mortgage Debt		Other Debt	Monthly Payment	Sales Price			
26%	\$804	0%	\$0	\$1,113	\$133,521			
26%	\$804	9%	\$278	\$835	\$100,142			
26%	\$804	n/a	N/A	\$804	\$96,433			
26%	\$804	15%	\$464	\$649	\$77,886			

Table 5. Affordable Homeownership Prices

- **1.** Fannie Mae recommends affordable housing based on household debt ranging from 35% to 41%.
- 2. Standard lending practices = 30 year mortgage at 6.75% annual interest rate and 90% financing.
- 3. The Fannie Mae mortgage calculator was utilized to identify the range of affordable housing.

The types of housing that would represent viable development opportunities, based on the local housing market are small lot, town home and condominium housing⁸. Each of these housing types has product that can be found within, or below, the high-end (\$133,521) price for affordable housing. The THR-SW and VC-SW sub-district provide for these housing types.

Affordable rental housing is defined by Metro as affordable for households at or below 80 percent of the area median household income. For Gresham, this equates to \$29,686 as the affordable rental housing income limit. Assuming affordable rent payments do not exceed 30 percent of monthly income, a family of four could afford a monthly rent of \$742.9 A review of rental listings for Gresham indicates that apartment units, at rents ranging from \$550 to \$900, would provide affordable renting housing for Springwater¹⁰. The VC-SW housing designations provided by the Plan would allow apartment dwelling units as part of a mixed-use building.

According to Metro's report "Damascus/Boring Concept Plan Affordable Housing Analysis" (May11, 2005), both attached single-family and high and medium density multi-family housing can be affordable to residents based on HUD affordability standards. In fact, the report states that attached single family (which is allowed under the THR-SW zone at 15 units/acre) is the only owner-occupied housing type affordable to households in the region earning 100% of the region's median household income. The report also states that high density and medium density multi-family residential units (allowed under the VS-SW zone) can be made affordable to households making between 51-80% of the region's MHI (starting at \$33,951/year) or more.

⁸ RMLS listings were reviewed for Gresham homeownership market.

⁹ This calculation was extrapolated from 2004 HUD income guidelines.

¹⁰ www.rent.com rental listings were reviewed for Gresham rental housing market.

Conclusion

The Plan provides affordable rental and homeownership opportunities. The proposed comprehensive plans amendments are consistent with this criterion.

E – Provision for sufficient commercial and industrial development for the needs of the area to be developed consistent with the 2040 Growth Concept design types. Commercial and industrial designations in nearby areas inside the Urban Growth Boundary shall be considered in comprehensive plans to maintain consistency.

Findings

The Plan includes four sub-districts to accommodate commercial and/or industrial development. The four sub-districts are Village Center, Neighborhood Commercial, Industrial and Research and Technology Industrial and are summarized below. See Table 6 for employment density assumptions:

Village Center-SW (VC-SW)

This sub-district is intended to be gathering place for employees and residents of Springwater. It will contain a mix of retail, office, civic uses, and housing opportunities in a pedestrian oriented area. It will serve the daily needs of the local neighborhood and the adjacent employment areas. It shall be served by a multi-modal transportation system with good access by vehicular, pedestrian, bicycle, and when appropriate, transit traffic.

Neighborhood Commercial-SW (NC-SW)

This sub-district is to provide for small to medium sized shopping and service facilities and limited office uses adjacent to the existing residential neighborhoods to the north and the adjacent planned industrial district. It is located at the intersection of a planned arterial and collector street.

Industrial-SW (IND-SW)

This sub-district provides a wide range of uses, including all the targeted industries such as advance materials, specialized software applications, recreational equipment and technology, and corporate headquarters as well as many traditional industrial uses. The prohibited uses include those that are heavy, traditional industrial uses (tanneries, metals manufacturing, chemical plants). Large format retail is restricted to ensure the availability and vitality of the lands for industrial uses. Warehousing and distribution are permitted only as accessory. The IND-SW zoning is located east of Telford Road and has about 424 gross buildable acres.

Metro's title 4 RSIA Industrial land protection standards were considered integral to this sub-district. Limits are placed on retail commercial and professional services that cater to daily customers by limiting such uses to no more than 3,000 square feet for a single use, and to no more than 20,000 square feet for multiple uses in single building or multiple buildings that are part of the same development project.

Research and Technology Industrial-SW (RTI-SW)

This sub-district is intended to provide industrial and related employment opportunities in office buildings. Primary uses include knowledge-based industries (graphic communications, creative services), research and development facilities, professional services primarily serving industrial businesses and workers, and medical facilities. The design will create pedestrian friendly areas and utilize green development practices. Development can take advantage of the views and access to creeks in the area. Its proximity to the Springwater Trail, Village Center, and Village Center Loop trail provides amenities. The RTI-SW sub-district is located west of Johnson Creek in the southern portion of Springwater (south of McNutt Road) and is about 149 gross acres of developable land.

Metro's title 4 Industrial land protection standards were considered integral to this sub-district. Limits are placed on retail commercial and professional services that cater to daily customers by limiting such uses to no more than 5,000 square feet for a single use, and to no more than 20,000 square feet for multiple uses in single building or multiple buildings that are part of the same development project.

Table 6 - Springwater Buildable Lands Analysis - Employment Density Assumptions

Plan Sub- District	Net Buildable Acres	Assumed Square Feet Per Unit ³	Assumed Floor Area Ratio	Employment Land Building Square Feet	Square Feet Per Employee	Jobs
VC-SW (Employment Portion)	5.5		0.50	118,820.8	350	339
RTI-SW	83.3		0.55	1,995,797.2	350	5,702
IND-SW	299.7		0.35	4,568,860.3	500	9,138
Total	594.3					15,330

Springwater was brought into the UGB primarily for the development of employment lands and as a place that could provide some "shovel-ready" land in a relatively short time period.

The proposed mix of Industrial and Research & Technology Industrial sub-districts in Springwater was based on findings made in the Springwater economic development needs analysis. These findings included:

- Springwater needed to be more diverse than depending on traditional manufacturing anticipated by the RSIA designation
- National trends require a different way of thinking about "primary jobs". Some companies that
 fall under manufacturing categories actually contain large numbers of non-manufacturing
 employees whereas others closely associated with manufacturing, such as Research and
 Development and Product Design, are classified as professional services.
- Some portion of new industrial development will be absorbed by existing space in Gresham.

 Research and Technology Industrial in office buildings can cover a broad spectrum of design, use and land requirements. A large category of these uses do not require face-to-face contact.
 Corporate centers, call centers and other related professional uses are in demand but may have no specific interest in downtown or town center locations.

The economic development analysis recommends target industries for Springwater (short, medium and long term). The targeted industries were developed based on consideration of:

- Existing regional industries and their support services as revealed by an analysis of historical and projected employment patterns in the region
- Interviews with local economic development and industry professionals
- National growth trends and current market conditions
- A review of published reports and industry clusters studies completed by other researchers and economic development organizations for the region and the state
- The limitations and advantages presented by the Springwater site

The targeted industries included:

- Advanced Metals
- Medical Devices
- Specialized Software Applications
- Forestry & Agricultural Biotechnology
- Recreational Equipment/Recreational Technology
- Corporate Headquarters
- Professional Services
- Renewable Energy Technology

The economic development analysis concluded that these targeted industries could be accommodated with the proposed mix of industrial and office sub-districts.

The IND-SW sub-district has many of the site attributes associated with RSIA. These include:

- Excellent arterial access (planned) that includes phased improvements to US 26 (two crossing are planned a northern over crossing and a southern interchange) and a new arterial that will traverse the industrial area connecting to the new US 26 interchange and a potential arterial connection to Boring/Damascus.
- Some mix of 20+ acre sites that provide opportunities to be aggregated into large developments generally in a square or rectangular configuration
- Flat lands

Ability to create an industrial district of 250 to 300 acres.

The Research and Technology Industrial district is somewhat separated from the RSIA Industrial district by the mainstem of Johnson Creek and the Springwater Corridor Trail. It will be connected to the RSIA Industrial district by a planned collector street (that ultimately will be built as an overcrossing US 26) and by a planned arterial street that will eventually connect to Rugg Road along the southern boundary of Springwater and the Research and Technology Industrial district. It will be served by Hogan Avenue that will be improved to a four lane arterial and is a planned primary transit route. Hogan Avenue will also be a main corridor to the Damascus/Boring Concept Plan area. The site has more slope than normally associated with industrial development but is suitable for office development.

The Village Center will be designed to meet the needs of future area industries, businesses, and residents. It will also be a key amenity and attraction for industrial and office development. As recommended by the economic development analysis it will be a walkable, mixed-use district, including medium density housing, retail, and commercial areas. The market assessment indicated the planned industrial and employment and new residential districts along with nearby existing residential neighborhoods will be sufficient to support the retail portion. The size of the Village Center is large enough to support a specialty grocery store, but it will not directly compete with the existing Gresham Regional Center or planned Damascus and Pleasant Valley Town Centers.

The small Neighborhood Commercial center provides an amenity to the nearby existing residential neighborhoods (which are currently underserved) and the planned industrial district. It is small in scale and intended to provide a variety of daily retail and service needs.

Conclusion

The economic development analysis conducted for Springwater recommends the four commercial and industrial sub-districts. It concludes that these are sufficient for the needed commercial and employment development in Springwater and are necessary for the successful economic development of nearly 15,000 jobs. The proposed comprehensive plan amendments are consistent with this criterion.

F. A conceptual transportation plan consistent with the applicable provisions of the Regional Transportation Plan, Sections 6.4.4 through 6.4.7 Regional Transportation Plan¹¹ and that is also consistent with the protection of natural resources either identified in acknowledged comprehensive plan inventories or as required by Title 3 of the Urban Growth Management Functional Plan. The plan shall, consistent with OAR Chapter 660, Division 11, include preliminary cost estimates and funding strategies, including likely financing approaches.

¹¹ Although the language of this Title 11 section refers to "Title 6 of the Urban Growth Management Functional Plan" Title 6 no longer concerns Transportation. Instead transportation elements have been moved to Title 6 Regional Transportation Plan. Specifically (as stated in section 6.3 -- Demonstration of Compliance with Regional Requirements) are 6.4.4 through 6.4.7, 6.6., 6.6.3 and 6.7.3. Section 6.6 (6.6.3) deals with amendments to the RTP which are not part of the proposal and thus are not applicable to this Report. Section 6.7.3 deals with Project Development Requirements and is not applicable for a Conceptual Transportation Plan and this Report.

Findings

The Springwater Plan District proposes a Springwater Transportation System Plan that will amend the City's current Transportation System Plan (TSP). The proposed TSP amendments document the planning framework, policies and strategies, system inventory and assessment, and forecast and alternatives, which have resulted in a conceptual transportation system plan. The conceptual transportation system plan consists of the following:

- Motor Vehicle Plan including Functional Street Classifications
- Transit Plan
- Bicycle and Pedestrian Plan
- Street Cross Sections
- Freight Master Plan
- US 26 Improvements
- Street Project List Including Costs and Funding Strategies
- Local Street Connectivity Map

Section 6.6.4 (RTP) Transportation System Analysis Required for Local Plan Amendments concerns "city comprehensive plan amendments that would recommend or require an amendment to the Regional Transportation Plan." The Springwater Plan District will require amendment to the RTP as it proposes new regional arterials, transit service, and multi-use trails. Potential RTP amendments include:

- Upgraded Hogan Avenue to 4 land arterial
- A new 4 lane arterial from Orient Drive to an upgraded 4 lane arterial Rugg Road
- A new east-west collector street
- Upgraded 2 land collector Telford, 252nd Avenue, and 282nd Avenue
- Design and access improvement to US 26
- Multi-use Village Center Loop and Employment Loop Trails

The Transportation System Analysis section of the Springwater TSP summarizes the modeling analysis that was used and that resulted in the proposed conceptual transportation plan. It is more completely documented in the Springwater Appendices. The City conducted the transportation system analysis for Springwater using the Metro regional travel demand model. The results of the analysis include identifying regional strategies, local transit, pedestrian and bike improvements, appropriate modal splits; improvements to the street system including connectivity standards, traffic calming methods and the need for significant capacity improvements in the Plan District. A separate (TGM Grant) project Springwater US 26 Concept Design and Access Study was completed for the Springwater plan. It recommends a phased approach to improvements as the land develops for industrial and other urban uses. At build-out there will be two new crossings. One is the north collector facility which will

ultimately be bridged over US 26 but in earlier phases with be an at-grade controlled intersection. The second is a southern arterial that will be a full interchange.

Section 6.4.5 (RTP) Design Standards for Street Connectivity describes that the design of local street systems should be such to keep through trips on arterial streets and provide local trips with alternative routes. In general, the section requires a map and provides guidance to landowners and developers on desired street connections. It also requires street connectivity standards that provide full street connections at no more than 530 feet except where streets cross Title 3 water, in which case the average spacing is 800 to 1,200 feet. In water crossing situations the larger spacing is to be interspersed with pedestrian accessways at no more than 530 feet when feasible.

The proposed transportation system plan is intended to meet these standards. The connectivity plan generally provides for connections every 300 feet for pedestrians and bicycles and every 530 feet for automobiles. It provides for protection of residential neighborhoods from potential traffic impacts at the northern edge of Springwater where a planned industrial district abuts an existing residential district. The 530 foot standard for street connections is not provided where the street crossing would impact streams and wetlands (Title 3 and Goal 5 resources). In these cases pedestrian "foot bridges" provide the extra connectivity when greater street spacing is required due to water crossings. Springwater is essentially a "greenfield" setting – the existing network of streets is rural and an entirely new network of connections will be needed to create the Plan District's vision of a new, urban and employment community.

The proposed street design cross sections are all "green streets." The guidelines and cross sections of Metro's Green Streets are used for those cross sections.

Section 6.4.6 (RTP) Alternative Mode Analysis. This section deals with improvements in non-SOV mode share. The Springwater proposed TSP includes a transit plan that shows regional and community bus service and transit streets. The land use types and densities along the proposed transit streets are transit supportive (village center, townhouse residential, and office employment center). The Village Center will have strong pedestrian linkages to the adjacent residential areas to its north and the adjacent office employment areas to its south. The bicycle and pedestrian system connects neighborhoods to the village center, to the office and industrial areas and to multi-use trails and transit stops.

As the Springwater TSP will amend each City's existing TSP, existing strategies found in those TSPs will also apply the Springwater.

Section 6.4.7 (RTP) Motor Vehicle Congestion Analysis. This section deals with how motor vehicle congestion is modeled and with regional motor vehicle performance measures. This section is not an applicable provision for Title 11 compliance but rather is an applicable provision for the City-wide TSPs.

Consistency with Title 3 – Title 3 deals with protecting beneficial water uses and functions and values of natural resources in water quality and flood management areas. The Springwater Plan District has identified and mapped water quality and floodplain areas and incorporated them into Floodplain and Natural Resource Overlays. In developing the conceptual transportation plan particular attention was

given to both minimizing the number of stream crossings and minimizing the length of those stream crossings – this is reflected in the Springwater Plan District plan map.

Preliminary cost estimates and funding strategies consistent with OAR Chapter 660, Division 11. Preliminary cost estimates and funding strategies were developed as part of creating the TSP and are consistent with OAR Chapter 660, Division 11. The Springwater TSP includes:

- Preliminary cost estimates
- A project and funding plan that includes a list of projects and description, cost, timing, jurisdiction, and likely funding sources for each project
- A discussion of funding strategies including grants, developer exactions, and transportation impact fee assessments

Conclusion

The Springwater TSP describes a conceptual transportation system including street functional classifications and design, pedestrian and bike plans, transit plans, connectivity and other local street design issues consistent with RTP, Title 3 considerations and preliminary costs, and likely funding strategies for needed improvements. The proposed comprehensive plan amendments are consistent with the criterion.

G. Identification, mapping and a funding strategy for protecting areas from development due to fish and wildlife habitat protection, water quality enhancement and mitigation, and natural hazards mitigation. A natural resource protection plan to protect fish and wildlife habitat, water quality enhancement areas and natural hazard areas shall be completed as part of the comprehensive plan and zoning for lands added to the Urban Growth Boundary prior to urban development. The plan shall include a preliminary cost estimate and funding strategy, including likely financing approaches, for options such as mitigation, site acquisition, restoration, enhancement, or easement dedication to ensure that all significant natural resources are protected.

Findings

The proposed Plan includes a natural resource protection plan. A Goal 5 ESEE analysis has been completed and is part of the proposed comprehensive plan amendments. The process included a natural resources inventory (identifying and mapping natural resources areas), a resources significance determination, an Economic, Social, Environmental and Energy (ESEE) analysis of the consequences of resource protection, an Environmentally Sensitive Resource Area (ESRA-SW) funding strategy and ESRA-SW resource protection standards in the development code. The Springwater Plan District established an ESRA-SW sub-district to implement Springwater's natural resource goals and to resolve conflicts between development and conservation of natural resources. The ESRA-SW development standards apply to those lands identified on the ESRA-SW map. After further review and an updated ESEE analysis in 2020 the ESRA was replaced with natural Resource Overlay (NRO).

The mapped and regulated areas include Johnson Creek and its tributaries; wetlands (including those identified in a Local Wetland Inventory), associated floodplains, and sloped areas (25 %+).

Green development practices are included in the Plan District development code. Green development practices are a toolbox of techniques that promote sustainable building practices. They include regulations that mimic and incorporate predevelopment hydrology of a site into future development. The intent is to minimize potential adverse impacts of stormwater run-off to water quality, fish and other wildlife habitat, and flooding. The use of these green development practices enhance water quality and control the stormwater flow utilizing techniques of retention, infiltration and evapotranspiration to treat runoff and reduce the volume of stormwater.

Conclusion

The Springwater Community Plan has:

- Extensively identified and mapped natural resources areas.
- Identified through the State Goal 5 process those natural resources areas to be protected and restored.
- Developed a funding and non-regulatory restoration strategy.
- Developed development code standards to protect and enhance the NRO areas while providing for urban development in the rest of the Springwater Plan District area.

The proposed comprehensive plan amendments are consistent with this criterion.

H. A conceptual public facilities and services plan for provision of sanitary sewer, water, storm drainage, transportation, parks and police and fire protection. The plan shall, consistent with OAR Chapter 660, Division 11, include preliminary cost estimates and funding strategies including likely financing approaches.

Findings

The proposed Plan includes a Public Facilities Plan (PFP) for sanitary sewer (wastewater), water, storm drainage (stormwater management) and parks (including open spaces and trails). The Springwater PFP specifically addresses the requirements of OAR Chapter 660, Division 11. For each element it includes an inventory and general assessment of the existing public facilities; a list of the significant public facility projects needed to support the proposed land uses; a rough cost estimate of each project; written descriptions and general location map of the proposed public facilities; goals, policies and future action measures; a statement of who will provide the services; estimates of when the projects would be needed; and a discussion of existing funding mechanism and a likely funding strategy for each facility.

The PFP also evaluated the TSP to be consistent with the State OAR and that work was incorporated into the proposed TSP. The Springwater PFP amends the current citywide PFPs.

Interviews with the police and fire/safety agencies did not identify the need for additional police or fire facilities.

Conclusion

The Public Facilities Plan (PFP) establishes a framework for how urban services will be developed and maintained with the implementation of the Plan. The PFP is consistent with OAR Chapter 660, Division 11. The proposed comprehensive plan amendments are consistent with this criterion.

I. A conceptual school plan that provides for the amount of land and improvements needed, if any, for school facilities on new or existing sites that will serve the territory added to the UGB. The estimate of need shall be coordinated with affected local governments and special districts.

Findings

Springwater land is within the Gresham/Barlow School District. Project staff worked with the District to determine Plan needs. The district has projected that new residential development in Springwater would add 1,150 to 1,500 new elementary and middle school students. This would require a new elementary and a new middle school. An elementary school requires 10 acres and a middle school requires 20 acres; but if sited together they could be on a 25 acre site.

The District did not identify a specific site but rather expressed a desire for a site near future students in Springwater. The part of Springwater proposed as RSIA industrial (east of Telford Road) does not permit schools. However, other non-RSIA industrial lands would permit schools under the City's community services development procedures that will be applied to the Plan. This provides adequate opportunity to site the schools, combined or separate.

Conclusion

A conceptual school plan has been developed in coordination with the Gresham/Barlow School District and is included in the proposal. The proposed comprehensive plan amendments are consistent with this criterion.

- J. An urban growth diagram for the designated planning area showing, at least, the following, when applicable:
 - 1. General locations of arterial, collector, and essential local streets and connections and necessary public facilities such as sanitary sewer, storm sewer, and water to demonstrate that the area can be served;
 - **2.** Location of steep slopes and unbuildable lands including, but not limited to, wetlands, floodplains and riparian areas;
 - 3. General locations for mixed-use areas, commercial and industrial lands;
 - **4.** General locations for single and multi-family housing;
 - 5. General locations for public open space, plazas and neighborhood centers, and

6. General locations or alternative locations for any needed school, park or fire hall sites.

Findings

The Springwater Plan District Plan Map (Plan Map) serves as the basic urban growth diagram and includes most of the applicable elements listed above including general locations of streets; the environmental areas (NRO); land use areas (mixed, commercial, office, industrial and residential) and open space, trails and parks.

The PFP has maps for each of the public facilities listed in 1 (plus parks and trails) that show how the area can be served. The TSP also has maps that show the different transportation facilities (streets, pedestrians and transit) and how the area can be served. As noted earlier, a specific conceptual location has not been sited but schools can occur in non-industrial areas. No needed fire or police facilities have been identified.

Conclusion

The applicable items listed in the section have been mapped and are included in the proposed Plan. The proposed comprehensive plan amendments are consistent with this criterion.

K. The plan amendments shall be coordinated among the city, county, school district and other service districts.

Findings

Development of the Springwater Community Plan included representatives of related jurisdictions and entities. Representatives of the City of Gresham, Metro, Multnomah County, and Gresham-Barlow School District served in active planning roles on work teams and/or on the Springwater advisory group known as the Community Working Group. Additionally the project has been coordinated with the Damascus/Boring planning effort with Springwater project staff participating on Damascus/Boring work teams and advisory groups.

Conclusion

The Plan amendments have been coordinated among the appropriate agencies. The proposed comprehensive plan amendments are consistent with this criterion.

Metro Conditions on Addition of Land to UGB (Ordinance No. 02-969B)

I. General Conditions Applicable to All Land Added to UGB

A. The city or county with land use planning responsibility for a study area included in the UGB shall complete the planning required by Metro Code Title 11, Urban Growth Management Functional Plan ("UGMFP"), section 3.07.1120 ("Title 11 planning") for the area. Unless otherwise stated in specific conditions below, the city or county shall complete Title 11 planning within two years. Specific conditions below identify the city or county responsible for each study area.

Findings

The City has an Urban Planning Agreement with Multnomah County that gives the City planning responsibilities for urban reserve planning. The City also has IGA (Gresham Contract #1897) with Multnomah County specific to the Springwater project that establishes a partnership with Multnomah County in developing an urbanization Plan for Springwater. The IGA established the City as the lead in the urbanization planning project. Study areas 6 and 12 (partial) in Multnomah County are the 2002 UGB expansion area included in the proposed Springwater Plan.

The Metro ordinance establishing the Springwater UGB expansion became effective on March 5, 2003. Specific condition A.1 requires completion of Title 11 planning within four years as an exception to this general condition. Adoption of the Plan is expected to be complete and effective by December 1, 2005 which is well before March 5, 2007 (4 years from March 5, 2003). As detailed in the compliance report the proposed Springwater comprehensive plan amendments are consistent with Title 11.

Conclusion

Through the adoption of the proposed Plan, the City will have completed the Title 11 planning within the time period established for Springwater. The proposed comprehensive plan amendments are consistent with the condition.

B. The city or county with land use planning responsibility for a study area included in the UGB, as specified below, shall apply the 2040 Growth Concept design types shown on Exhibit N of this ordinance to the planning required by Title 11 for the study area.

Findings

The December 2002 Metro 2040 Growth Concept map Springwater designations included three design types:

- The area east of Hogan Road (242nd Avenue) as Regionally Significant Industrial Areas (RSIA).
 RSIA are industrial areas with site characteristics that are relatively rare in the region that render them especially suitable for industrial use.
- The area directly adjacent to Hogan Road was designated as a Corridor. Corridors are along good quality transit lines, feature a high-quality pedestrian environment, convenient access to transit and a density recommendation of 25 persons per acre.
- The rest of the lands were designated as Inner Neighborhood. Inner Neighborhoods are residential areas accessible to jobs and neighborhood businesses with smaller lot sizes with a density recommendation of 14 persons per acre.

In developing this Plan, some land was found to be unsuitable for industrial or employment uses however, most of the developable lands have been designated for employment related uses.

The Springwater Community Plan represents a greater level of detailed planning, site analysis, and setting community goals than had been done at the time it was brought into the UGB and Metro 2040 Growth Concept Design designations were applied.

The major steps in the planning process were:

- Inventory of base conditions and projections of land-use, transportation, natural resources and infrastructure needs
- Market analysis evaluating current market conditions and trends impacting economic development of industrial uses, village center characteristics and housing needs
- Initiation and carrying out of public process to gain input and provide information.
- Establishment of an advisory group, the Community Working Group (CWG), a 23 member group
 representing a diversity on interests including Springwater residents and property owners;
 neighborhood associations; business owners; developers; school districts; fire, police and other
 urban services providers; elected and appointed officials; and environmental and livability
 organizations
- Establishment of project goals
- Development of four scenario plans
- Evaluation of the scenarios and preparation of a draft Concept Plan
- Endorsement of final draft Concept Plan
- Development of comprehensive plan amendments to establish the Springwater Plan District

This planning process has resulted in a Springwater Plan that is different than the original UGB 2040 Design types. Revisions to the 2040 Growth Concept Design designations based on this greater level of planning are recommended as follows:

- The land east of Telford Road and 262nd Avenue shown on the plan map as IND-SW will remain as RSIA.
- There are two areas east of Telford/262nd Avenue that are changed from the original RSIA designation. One is a small area of sloped land southeast of Palmblad/262nd and Telford that is proposed as LDR-SW and would be Inner Neighborhood. The second is a small commercial area near Orient Drive that is proposed as NC-SW and would be Employment. Employment areas include various types of employment and some residential development with limited commercial uses and recommended density of 20 persons per acre.
- The land generally between Hogan Avenue and Telford Road/262nd Avenue and just to the south of McNutt Road that is proposed as RTI-SW would be Industrial.
- The Corridor designation along Hogan Avenue would remain and would encompass the Village Center, the THR-SW sub-district where it abuts Hogan Avenue and the OFF-SW sub-district where it abuts Hogan Avenue.
- The rest of the land, including the LDR-SW, VLDR-SW and the THR-SW sub-districts that are not on the Hogan corridor would be Inner Neighborhood.

The major change to 2002 UGB 2040 Growth Concept design types is to the land between Hogan and Telford that was designated as RSIA but which is proposed to be a mix of inner neighborhood, industrial, employment and a nodal extension of corridor.

- The area directly east of Hogan Avenue (and shown as VLDR-SW and LDR-SW) that is proposed as Inner Neighborhood is characterized by diagonally flowing tributaries (Botefuhr and Brigman creeks) of Johnson Creek. The land between the two tributaries has a dense forest canopy with slopes between 5 to 10% in some areas and 10 to 25% slopes in much of the area. There is also some area of greater than 25% slope. The rest of the Inner Neighborhood area is on 5 to 15% or higher slopes with only a small amount of less than 5% slope.
- These two tributaries and sloped land near Johnson Creek make it impractical to plan a new arterial street to serve this area. Planned access to US 26 will be limited to the south interchange. However, the area will have good access to the Industrial district via the planned north collector.
- The small section of LDR-SW on the east side Johnson Creek is an area with slopes of 5 to 25% and is thus proposed for Inner Neighborhood.
- The residential areas will support the Village Center, providing an evening presence (as opposed
 to the daytime presence of the industrial and office districts). The combination of steep slopes,
 natural resources (two tributaries and extensive forested canopy) and as residential will
 support the Village Center and provide housing for the future employment and industrial areas
 and is more compatible with the natural resources it is appropriate for Inner Neighborhood.
- The Village Center is proposed as an extension of the Corridor district as a nodal area. The Village Center will be a mixed-use development that will develop at transit supportive densities and thus consistent with the existing corridor designation.
- The Research and Technology Industrial area is proposed as an Industrial district. Although there are significant clusters of less than 5% slopes there is a considerable area of 5 to 10% and 10 to 15% slopes associated with McNutt Creek and Sunshine Creek. Slopes, natural resources and flood plain associated with the west side of Johnson Creek prevent the possibility of aggregating a large parcel for RSIA type development. Nor will the area have direct visibility to US 26. It will have access to US 26 at the southern interchange via a planned arterial that will connect to Rugg Road at the southern edge of Springwater.
- The Research and Technology Industrial district will provide many of the same uses as the RSIA Industrial district but also for targeted industries such as a corporate headquarters and professional services and is intended to accommodate forms of future industrial uses. The economic development analysis found the business services are "dramatically underrepresented in Gresham" and said it is a "key to the recruitment of new industries of all types". Linking this sector to the Village Center would reinforce the Village Center and help attract other small businesses. Retail and professional service uses that cater to daily customers in the Research and Technology Industrial district are limited to 5,000 square feet

per use and 20,000 square feet for multiple uses. Although slope and access constraints make this area unsuitable for RSIA development its economic development potential for corporate headquarters and for professional, scientific and technical services and limits on retail and professional services use make it appropriate for Industrial.

• The small (six plus acre) Neighborhood Commercial district located near Orient Drive at the northern limit of Springwater will provide for small to medium sized shopping and service facilities and limited office uses. It is adjacent to the existing residential neighborhoods to the north and the adjacent Springwater Industrial district. Retail and service uses are limited in size and primarily cater to workers and nearby residents. As an example retail stores are limited to 10,000 square feet, restaurants to 3,500 square feet, a grocery store to 35,000 square feet, and professional services to 5,000 square feet. It is appropriate for Employment.

Conclusion

The Springwater planning process in its inventory and needs assessment phase applied the 2040 Growth Concept Plan designations as adopted in 2002. However, in subsequent planning process it was found that some land was unsuitable for the RSIA designation mainly related to slope, environmental constraints and access and visibility to US 26. Additionally it was found that this same area was more suited for Inner Neighborhood, Corridor, Industrial and Employment designations. This was mainly for economic development purposes and to take advantage of site characteristics. Title 11 expects the detailed level of planning that has occurred with the community over the past 18 months. It is appropriate that the 2040 Growth Concept Plan Map be refined based on this planning effort and it is recommended that the changes outlined in the findings above be applied as the 2040 Growth Concept Plan Map is updated after the Springwater Plan is adopted. This condition is met.

C. The city or county with land use planning responsibility for a study area included in the UGB shall apply interim protection standards in Metro Code Title 11, UGMFP, section 3.07.1110, to the study area.

Finding

The City and Multnomah County entered into an IGA (Gresham Contract #1897) effective in May 2004. The IGA specifically provides that "County shall continue to apply interim protection standards in Metro Code Title 11 UGMFP and in the Conditions of Ordinance 02-969B."

Conclusion

Multnomah County is applying the interim protection standards and this condition is met.

D. In Title 11 planning, each city or county with land use planning responsibility for a study area included in the UGB shall recommend appropriate long-range boundaries for consideration by the Council in future expansion of the UGB or designation of urban reserves pursuant to 660 Oregon Administrative Rules Division 21.

Finding

The Springwater expansion area is bounded to the west and north by the existing city of Gresham. It is bounded to the south by the Damascus 2002 UGB expansion, an area that is now part of the City of Damascus. The only non-UGB area adjacent to Springwater is unincorporated Multnomah County lands to the east. The aforementioned City/County IGA has the following agreement concerning Rural/Urban Edge Planning: "D.1 Consistent with the joint objectives of the aforementioned resolutions, City and County will coordinate development of a permanent hard rural/urban edge between the Springwater UGB boundary and the unincorporated rural Multnomah County to the east that are part of the West of Sandy River Rural Area Plan. D.2 Actions necessary to accomplish a hard rural/urban edge will be included in the Plan for Springwater and the amended West of Sandy River Rural Area Plan." Pursuant to this IGA the City would recommend no change to the UGB on the east side of Springwater.

Conclusion

Springwater is surrounded by lands within the UGB on its west, north, and south sides. The City and the County have established a hard urban/rural edge at the east boundary of Springwater. The City recommends no change to the UGB adjacent to Springwater. This condition is met.

E. Each city or county with land use planning responsibility for a study area included in the UGB shall adopt provisions in its comprehensive plan and zoning regulations – such as setbacks, buffers and designated lanes for movement of slow-moving farm machinery – to ensure compatibility between urban uses in an included study area and agricultural practices on adjacent land outside the UGB zoned for farm or forest use.

Finding

A major purpose of the aforementioned Gresham/Multnomah IGA is to "join in a common strategy to support the timely development of Springwater and the creation of a permanent and thriving urban/rural edge." This edge is located at the east extent of Springwater, partly along 282nd Avenue where adjoining lands are MUA-20 (Mixed Use Agricultural) and partly along EFU (Exclusive Farm Use) zoned land west of 282nd Avenue. Elements of the plan that support this agreed purpose and this condition include:

• Designating all of the Springwater land at this edge as Industrial. There was consideration during the scenario alternatives evaluation to have a neighborhood commercial area on 282nd Avenue. However, this alternative was not selected as evaluations indicated that there is less conflict between farm operational practices and industrial users as opposed to urban residential and commercial uses. Industrial uses are less likely to be concerned about noise, hours of operation (early morning, late night), and odor and field burning/aerial spraying than residential or commercial users. Additionally, industrial users are less likely to cause problems to rural farm users such as trespassing, vandalizing and theft than urban residential or commercial users.

- The current MUA-20 lands are separated from Springwater by 282nd Avenue. The current EFU lands will be separated from Springwater by a proposed community street. Buildings with street frontage in the Springwater Industrial development will have a required setback.
- The designation of 282nd Avenue as a collector rather than as an arterial street. Additional access management controls will be applied to the west side of 282nd Avenue so that Springwater development will not access off of 282nd Avenue. These actions reduce the conflict between commuter traffic to Springwater and the rural traffic.
- Routing northbound traffic from the south (Damascus) to connect to US 26 west of 282nd Avenue. This will also lessen conflicts between Springwater commuter traffic and rural traffic on 282nd Avenue.

Conclusion

The industrial designation at the edge, separation between Springwater and rural area by streets and building setback, and the classification and access control of 282nd Avenue help ensure the compatibility between Springwater and the adjoining mixed agricultural and exclusive farm zoned lands. This condition is met.

F. Each city or county with land use planning responsibility for a study area included in the UGB shall apply Title 4 of the UGMFP to those portions of the study area designated Regionally Significant Industrial Area ("RSIA"), Industrial Area or Employment Area on the 2040 Growth Concept Map (Exhibit N). If the Council places a specific condition on a RSIA below, the city or county shall apply the more restrictive condition.

Finding

As detailed in General Condition 'B' the Springwater Planning process has resulted in a finding that while most of the area shown as RSIA on Exhibit N should be retained some of the area shown as RSIA is better suited for Inner Neighborhood, Corridor and Employment designations.

The proposed Industrial-SW (IND-SW) sub-district will apply Title 4 for RSIA lands. This is appropriate as the area will have access and visibility to US 26. The IND-SW limits retail and profession service uses that cater to daily customers to occupy no more than 3,000 square feet of sales or service area in a single outlet, or multiple outlets that occupy no more than 20,000 square feet. The IND-SW also limits the division of 50 acre or more lots. Both of these provisions are provided in Title 4 (3.07.420) regarding RSIA. Also findings are made in this report that the proposal is consistent with specific conditions that apply to the RSIA.

The proposed Research and Technology Industrial-SW (RTI-SW) sub-district will apply Title 4 for Industrial lands. The RTI-SW will limit square footage of single retail and professional services uses to 5,000 square feet and to multiple outlets to 20,000 square feet (as provided for in Title 4 for Industrial).

The proposed Neighborhood Commercial-SW (NC-SW) sub-district will apply Title 4 for employment lands. This sub-district generally allows small and medium sized retail uses with retail stores limited to 10,000 square feet, restaurants to 3,500 square feet, a grocery store to 35,000 square feet, and professional services to 5,000 square feet.

Conclusion

The proposed IND-SW sub-district applies Title 4 for RSIA, the proposed RTI-SW applies Title 4 for Industrial and the proposed NC-SW sub-district applies Title 4 for Employment and this condition is met.

G. In the application of statewide planning Goal 5 (Natural Resources, Scenic and Historic Areas, and Open Spaces) to Title 11 planning, each city and county with land use planning responsibility for a study area included in the UGB shall comply with those provisions of Title 3 of the UGMFP acknowledged by the Land Conservation and Development Commission ("LCDC") to comply with Goal 5. If LCDC has not acknowledged those provisions of Title 3 intended to comply with Goal 5 by the deadline for completion of Title 11 planning, the city or county shall consider any inventory of regionally significant Goal 5 resources adopted by resolution of the Metro Council in the city or county's application of Goal 5 to its Title 11 planning.

Finding

Metro has not adopted a Goal 5 program and therefore LCDC has not considered or found Metro's Goal 5 program in compliance with the State Goal 5 rules. Therefore the part of this condition that applies is "the city ... shall consider any inventory of the regionally significant Goal 5 resources adopted by resolution of the Metro Council in the city's ... application of Goal 5 to its Title 11 planning."

The Springwater planning for natural resources began with an inventory and needs analysis. As is stated in the natural resources report that is part of the comprehensive plan amendments: "These sources included: "1. Metro's baseline information for riparian and wildlife resources, *specifically Metro's adopted regionally significant habitat inventory* ...The planning team found this inventory for Metro's Goal 5 resources needed refining to better understand the possibilities after future development. The areas that were misinterpreted or in a few cases overlooked in Metro's high-level air photo evaluation were corrected through ground-level observation ... consistent with Metro's inventory, the project found most of the riparian areas and waterways are assumed to be regionally significant." The inventory was the basis for the Goal 5 ESEE analysis that was done for Springwater.

Conclusion

The natural resources planning for Springwater specifically included Metro's adopted regionally significant Goal 5 resources as indicated in the Natural Resources report. This condition is met.

H. Each city and county with land use planning responsibility for a study area included in the UGB shall provide, in the conceptual transportation plan required by Title 11, subsection 3.07.1120F, for bicycle and pedestrian access to and within school sites from surrounding area designated to allow residential use.

Finding

No specific place in Springwater was designated a school site (consistent with the Gresham/Barlow School District's direction) but the need for future elementary and middle school was identified. The proposed Springwater development code would allow schools in the residential, mixed-use, and employment Springwater sub-districts but not in the industrial sub-district. This means that any school sited would be west of Telford Road. The Springwater TSP includes a bicycle and pedestrian plan that details that all arterial, collector and important local connecting streets will have bicycle lanes and sidewalks. Additionally it details an off-street trails system that also provides for bicycle and pedestrian traffic. This system of arterials, collectors, important local connectors and off-street trails will provide good student access from the residential sub-districts to any school site located west of Telford Road. In addition all local streets that will have sidewalks which enhance future access to a school and any school site proposed in the RTI-SW would require an additional access plan for connections between the school site and adjacent residential areas.

Conclusion

Bicycle and pedestrian access to school sites will be provided by future arterial, collector, local connectors and local streets as well as off-street trails. The condition is met.

A. Study Areas 6 (partial), 10 (partial), 11, 12, 13, 14, 15, 16, 17, 18 and 19 (partial)

1. Clackamas and Multnomah Counties and Metro shall complete Title 11 planning for the portions of these study areas in the Gresham and Damascus areas as shown on Exhibit N within four years following the effective date of this ordinance. The counties shall invite the participation of the cities of Gresham and Happy Valley and all special districts currently providing or likely to provide an urban service to territory in the area. If a portion of the area incorporates or annexes to the City of Happy Valley or the City of Gresham prior to adoption by Clackamas and Multnomah Counties of the comprehensive plan provisions and land use regulations required by Title 11, the Metro Council shall coordinate Title 11 planning activities among the counties and the new city pursuant to ORS 195.025.

Finding

As was noted earlier, the City has an Urban Planning Agreement with Multnomah County that gives the City planning responsibilities for urban reserve planning. The City also has an IGA (Gresham Contract #1897) with Multnomah County specific to the Springwater project that establishes a partnership with Multnomah County in developing an urbanization plan for Springwater. The IGA established the City as the lead in the urbanization planning project. The study area 6 and 12 (partial) in Multnomah County is the 2002 UGB expansion area included in the proposed Springwater Plan.

Additionally the City has an agreement with Metro to participate in the Clackamas County and Metro-led Damascus/Boring Concept Plan project that involves 2002 UGB expansion areas covered under these special conditions. The City is actively participating in the Advisory Committee, the Land Use Work Team, the Transportation Work Team, and the Natural Resources Work Team.

The Metro ordinance establishing the Springwater UGB expansion became effective on March 5, 2003, with the four year date being March 5, 2007. The current hearing scheduled is to have, at the latest date, an enactment ordinance on November 1, 2005, with an effective date 30 days later.

Conclusion

Multnomah County has entered into an IGA providing for Gresham to lead the Springwater Plan effort. The Plan is scheduled to be effective on December 1, 2005 well before the four year period that ends on March 5, 2007. Gresham was invited by Metro and Clackamas County to participate in the Damascus/Boring Concept Plan project and is an active participant in the main advisory committee and several of the functional work teams. This condition is met.

2. In the planning required by Title 11, subsections A and F of section 3.07.1120, Clackamas and Multnomah Counties shall provide for annexation to the Tri-met district of those portions of the study areas whose planned capacity for jobs or housing is sufficient to support transit.

Finding

According to the TriMet District the Springwater Community Plan area is already within the District's boundary. A transit plan that was developed in coordination with TriMet is included in the Springwater TSP.

Conclusion

Springwater in is the TriMet District and this condition is met.

3. In the planning required by Title 11, Clackamas County shall ensure, through phasing or staging urbanization of the study areas and the timing of extension of urban services to the areas, that the Town Center of Damascus, as shown on the 2040 Growth Concept Map (Exhibit N) or comprehensive plan maps amended pursuant to Title 1 of the UGMFP, section 3.07.130, becomes the commercial services center of Study Areas 10 and 11 and appropriate portions of Study Areas 12, 13, 14, 17 and 19. Appropriate portions of these study areas shall be considered intended for governance by a new City of Damascus. The Damascus Town Center shall include the majority of these areas' commercial retail services and commercial office space. Title 11 planning for these areas shall ensure that the timing of urbanization of the remainder of these areas contributes to the success of the town center.

This condition regards Clackamas County and the Damascus Town Center and is thus not applicable to the Springwater comprehensive plan amendments.

4. In the planning required by Title 11, Clackamas and Multnomah Counties shall provide for separation between the Damascus Town Center and other town centers and neighborhoods centers designated in Title 11 planning or other measures in order to preserve the emerging and intended identities of the centers using, to the extent practicable, the natural features of the landscape features in the study areas.

Finding

City staff with the Springwater Plan project has participated and provided information to the Damascus/Boring Concept Plan project. One result of that participation is that the Springwater Plan was part of the alternatives maps and the evaluation of those maps to arrive at a proposed Damascus/Boring hybrid concept plan. This means that the location of the Damascus Town Center can take into account neighborhood commercial land proposed for Springwater.

Two commercial areas are proposed for Springwater. A small 5.6 net acre site is proposed at the north edge of Springwater near Orient Drive. It is intended to provide local services to the planned Industrial district and the existing Gresham residential district to the north. Floor area is restricted (3,500 sq. ft. for restaurants, 5,000 for offices, 10,000 for retail and 35,000 for grocery). Its size, limited floor area and location would not affect the identity of the Damascus Town Center. The other commercial area is an 18.9 net acre "Village Center". The Village Center is a mixed-use area allowing housing above retail and commercial space. It is located on Hogan Avenue north of McNutt Creek and the proposed Office district and about 1,800 feet north of the Clackamas County line. Its primary purpose is to provide amenity for the Springwater industrial and employment districts. The planned residential districts along with nearby existing City residential neighborhoods will support the village center. Generally office and clinic uses are limited to 10,000 square foot footprint and retail to a 35,000 square foot print (with the intent of a grocery store). Its location, size and orientation to Springwater will not affect the identity of the Damascus Town Center.

Conclusion

The Springwater planning effort has been coordinated with the Damascus/Boring Concept Plan effort to inform and ensure that neighborhood commercial areas in Springwater will not affect the identity of the Damascus Town Center. The two commercial areas planned for Springwater are limited in scale, at significant distances from the County line (and Damascus city limits), and are oriented towards Springwater and thus will not affect the Damascus Town Center identity. The condition is met.

5. If, prior to completion by Clackamas County of Title 11 planning for the Damascus Area, the county and Metro have determined through amendment to the 2000 Regional Transportation Plan to build the proposed Sunrise Corridor, the county shall provide for the preservation of the proposed rights-of-way for the highway as part of the conceptual transportation plan required by subsection G of section 3.07.1120 of Title 11.

This condition regards Clackamas County and the Damascus Area and is thus not applicable to Springwater comprehensive plan amendments.

6. Neither Multnomah County nor, upon annexation of the area to the City of Gresham, the city shall allow the division of a lot or parcel in an area designated RSIA to create a smaller lot or parcel except as part of the lot/parcel reconfiguration plan required in Condition 7.

Finding

The City and Multnomah County entered into an IGA (Gresham Contract #1897) effective in May 2004. The IGA specifically provides that "County shall continue to apply interim protection standards in Metro Code Title 11 UGMFP and in the Conditions of Ordinance 02-969B." That would include this Condition.

Land, when annexed into the City, will be designated as one of the Springwater land use sub-districts. The proposed Industrial-Springwater sub-district that implements RSIA includes the Title 4 provisions concerning the division of lots or parcels. This means that, once in the City of Gresham, no land divisions will occur except as provided by Title 4.

Conclusion

Multnomah County is currently enforcing Title 11 interim protection standards and these conditions of approval. Gresham will impose Title 4 land division restrictions upon annexation of RSIA lands. This condition is met.

7. Multnomah County or, upon annexation of the area to the City of Gresham, the city, as part of Title 11 planning, shall, in conjunction with property owners and affected local governments, develop a lot/parcel reconfiguration plan for land designated RSIA that results in the largest practicable number of parcels 50 acres or larger.

Finding

The requirements of this condition do not fall within that which the City could accomplish through the use of regulation. Accordingly, it is not possible to point to any regulation that will ensure compliance with this condition. The City cannot require landowners to combine their properties for sale or development.

The City has made significant strides in accomplishing land assembly. This task predominately falls under the responsibility of the City's economic development and outreach efforts. The City is devoting significant staff time to encourage land owners to work together to assemble larger parcels.

The Springwater economic development research notes there are several examples of property owners' agreements, which can be effective in land assembly, and in both giving control to a group of property owners and in providing simpler negotiations and potential purchase process for a potential buyer/end user. An example of this is Real Estate Investment Trusts (REIT).

One step that the City has taken is a "Brokers Forum", to help property owners in the Springwater area to consider land assemblage along with other issues that relate to future sales of property. A second forum will be scheduled focusing on the land assembly strategies, such as a REIT, that property owners may want to consider.

Action measures that will help achieve land assemblage are part of the proposed Economic Development Goal (10.802). They include conducting a parcel-level inventory of all industrial zoned

land to create "land briefs" for each parcel and to prepare a list of brokers and owners based on the inventory and to continue to schedule meetings of these brokers and owners.

Additionally, the City has created a strategy for annexation and development that should prove beneficial in creating usable pieces of land. The Springwater area has been broken up into 14 modules, as shown in figure 2 below. Any one of these would be logical annexation modules, and logical extensions of public services. Therefore, as annexation potentials develop, the City has the ability to quickly calculate whether the double majority exists in any module, and if it does, what can be expected for providing services and developing property.

